

CICLOVIA DELLO STIRONE

San Genesio). The route is a ring with by train. some alternative routes one might

Even though it isn't difficult, the bicy- want to take according to seasonal cle route Stirone goes up the valley of variables. After leaving from Fidenza the stream for a long time, on a pleas- railway station and crossing the town antly varied itinerary with some quite historic centre, in the "Luce" suburban rough stretches (narrow passages, district you reach the right bank of sharp turns on ground which is stony the Stirone River, which will guide the or with holes, roots, etc.). The land- route, A detour on small roads without interspersed with rows of large trees ence of the river Ghiara, after which (oak, mulberry), to the hilly forests you go back up to the side of the rivthat cover the hills of Vigoleno, pass- erbed until Scipione Ponte, near the ing through the Stirone river environ- park visitor centre. Other sections of ment, enclosed between steep escarp- the route, on the path a short distance ments and always dotted with willows from the riverbed, lead to the village of colourful bee-eaters or observing the course, where you can embark on the fossils make it an even more excit- final climb to Vigoleno, a hilltop village ing excursion. There is no shortage with ancient buildings made of the of interesting historical monuments warm and yellowish local sandstone. in the urban sections of the route
The itinerary then continues on ordi-(Fidenza, Vigoleno, Salsomaggiore) or nary roads towards the spa town of in the rural context, with its individual Salsomaggiore, where you can plan old and isolated buildings (the Roman- your return to Fidenza, either by ridesque churches of San Nicomede and ing along a comfortable bike path, or



Ten cycling routes within the parks and nature reserves of Emilia- Romagna, which allow you to enjoy wonderful landscapes in the hills and plains while discovering not only the beauty of nature and the environment, but also history and architecture. These routes are intended for all cycling enthusiasts, but also for the less experienced cyclists. They are mapped out with varying degrees of difficulty and can be ridden for the most part by mountain bike, but in some cases also with a normal bicycle. The technical data provided for each bicycle route describes all relevant information in order to choose the most appropriate itinerary: length, gradient, degree of difficulty, travel time and useful contacts. The different bicycle routes are also accessible by train with a path "to the park" marked by specific signage, which departs from the nearest railway station and arrives at the gates of the protected area. Trenitalia provides the bike on board service for a small extra fee of 3.5 euros. Before leaving it is advisable to check out the timetables, prices and conditions on: www.trenitalia.com.

HELPFUL HINTS

WHICH BICYCLE TO USE

In principle, any mountain bike is fine, and for riding along some paths even the city bike will do: at most, in the few trouble spots, you will have to get off the bicycle and walk for a few metres. The highly-trained biker will not even need clarifications, and yet one should treasure the golden rule that says to go slowly, even in relatively easy routes like these, where, by the way, there are steep descents that are potentially treacherous, especially if unpaved. Those who ride fast will gain only a few seconds, and risk falling, maybe getting hurt seriously, whereas those who ride leisurely are sure to have real fun.

Piacenza

Castell' Arquato

Vernasca • -

DEL TREBBIA

Gazzola •



service points because the proper ones (bicycle mechanics) are located in the cities, and therefore where the routes start, while possible "minimal" assistance (from the tyre pump to the classic screwdriver) can be found almost everywhere. This notwithstanding, during each ride of this kind each biker must be self-sufficient at least when dealing with normal puncture cases and elementary repairs, which means bringing along the normal equipment any bicycle for suburban tours ought to be provided with. The bike bag should always include a medication kit (plasters, disinfectant and personal medicines).

This guide doesn't provide a list of

BICYCLE SERVICE

IMPORTANT NOTES

It is recommended to comply with the rules of the road and wear protective equipment and clothing that can ensure the well-being necessary to ride safely. Also keep in mind that even though you are riding along bicycle lanes, the presence of hikers walking is very likely: indeed, they are the ones who always have right of way.





CICLOVIA DEL TREBBIA

The Trebbia bicycle path is charac- willows, in practice on flood bed ter-

terised by a remarkable diversity of races never reached by the floods, but

environments. It starts by crossing a stone's throw from the braided blue

the urban environment of the historic Trebbia meandering among the peb-

centre of Piacenza: once you've left the bles. After the advisable visit to the vil-

railway station you ride cobblestone- lage of Rivalta you return to the bridge

paved streets, largely pedestrian or over the Trebbia to undertake a second

without much in the way of traffic, ring, all on country roads, heading to

among Romanesque churches and live- Roveleto Landi and Pieve Dugliara,

river environment, where you ride on which inhabit the riverbed

a trail through the sparse poplars and

Ciclovia

dello Stirone

CICLOVIA Ferrara Modena an Lazzaro di Saveni Ozzano Emilia • Brisighella Forli Cesena Rimini • DEI GESSI

TECHNICAL DATA

PROTECTED AREAS: Stirone e Piacenziano Regional River Park

LENGTH: 42 km the entire itinerary which can be travelled in both directions. If you do not go up to Vigoleno subtract 7 km. If you are using the railway line Fidenza-Salsomaggiore subtract 10.5 km. Deviations result in differences of some kilometres without significant

300 m if you also go to Vigoleno, another 100 m to Salsomaggiore **DEGREE OF DIFFICULTY:** moderate to Trabucchi; average in other cases because of length and gradient. TRAVEL TIME: one day

GRADIENT: 100 m to get to Trabucchi;

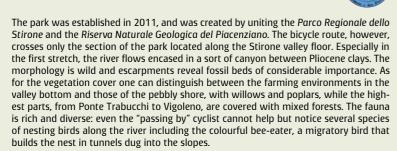
ADDITIONAL INFORMATION: Visitor centre and nature museum loc. Scipione Ponte 1 Salsomaggiore Terme Tel. (+39) 0524 581139 info.stirone-piacenziano@

parchiemiliaoccidentale.it

www.parchidelducato.it



STIRONE E PIACENZIANO REGIONAL RIVER PARK





CICLOVIA DEL TARO

The bike path Taro is composed of two where you turn left to close the ring



TECHNICAL DATA

different routes, which are physically passing through Gaiano. Here, possibly, distinct but complementary. If desired, you may connect with the ciclovia dei they may be ridden one after the other. Boschi di Carrega (bike path Carrega

You start from the Collecchio railway Woods). The environment is always station and, after crossing the centre of rural, without traffic, between hedges, town, you go south along the old Cisa with rows of mulberry trees and iso-State road for a couple of kilometres, lated oak or walnut trees between the turning right onto secondary roads up fields. The second loop also starts from to Corte Giarola, the monumental com- Corte Giarola but winds near the Taro plex of great historical and architec- and the ancient canals that branch off tural charm, as well as the park head- from the main body of water, in river guarters and visitor centre, where one environment proper (woods, thickets. can also rent bicycles. The first route rocky environments of gravel bed), on is rather easy, all on flat terrain, along a path with natural ground, which is quiet rural roads that wind their way flat, yet pleasantly varied and more south (upstream) touching the monas- "adventurous". You'll need to pay a littic building of Oppiano, an ancient tle attention to some sudden changes stopping point for pilgrims crossing the of direction, some relatively narrow valley floor towards Fornovo, along the passage or with a little rough bottom Via Francigena to Rome. Beyond the (rocks, roots, puddles sometimes), and village of Villanova you reach Ozzano a few small fords. Taro, back on the Cisa State road.

in the second (trails and a little bumpier tracks, though not difficult)

PROTECTED AREAS:

GRADIENT: minimal

Taro Regional River Park

LENGTH: about 20 km the first

route and about 6 km the second

DEGREE OF DIFFICULTY: low in the

first route (roads and little roads,

paved or gravelled) and medium

TARO REGIONAL RIVER PARK



TRAVEL TIME: half day

ADDITIONAL INFORMATION:

loc. Pontescodogna - Collecchio

info.taro@parchiemiliaoccidentale.it

NOTES: possibility to rent mountain

Park centre Corte Giarola,

Tel. (+39) 0521 802688

www.parchidelducato.it

bikes at the Corte di Giarola

(also open on Sundays)

Strada Giarola 11

The park protects about twenty kilometres of the Taro River flow, from the Via Emilia to Parma, and up to Fornovo. The landscape ranges from parched expanses of gravel on the riverbed, to the surrounding cultivated fields, and riparian thickets. The protected area includes the wide riverbed and the nearby river terraces, both historically marked by man's intense exploitation, but still characterised by a wide variety of environments of great natural value and fundamental importance for migratory birds who stand on the banks of the Taro during seasonal movements. On the sides of the river there are flood plain areas where the rare Tamarisk appears and fireweed and blueweed bloom. There are dry meadows with dense patches of sea-buckthorn and precious orchids as well as vast cultivated fields crossed by ancient canals and dotted with ancient historical rural and religious buildings. Among the birds on the riverbed we should mention: the common tern, the little tern, the little plover and the rare and elusive stone curlew.



TECHNICAL DATA

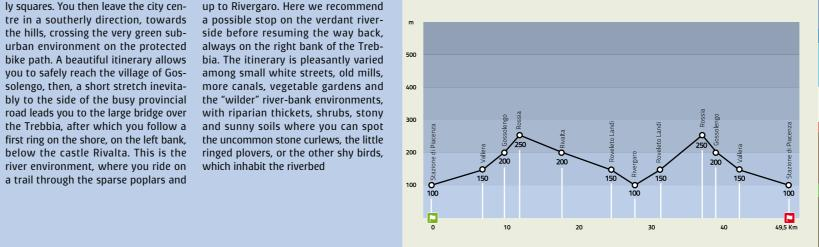
detours

PROTECTED AREAS:

Trebbia Regional River Park **LENGTH:** about 50 km without

GRADIENT: 300 m TRAVEL TIME: one day **DEGREE OF DIFFICULTY:** low to medium depending on the conditions of the ground in the stretch, more or less muddy, on the Trebbia riverbed, and taking into account that the length is not negligible.

ADDITIONAL INFORMATION: Provincia di Piacenza Corso Garibaldi 50, Piacenza Tel. (+39) 0523 795480 info.trebbia@parchiemiliaoccidentale.it www.parchidelducato.it



TREBBIA REGIONAL RIVER PARK



The Parco Fluviale del Trebbia is the latest park set up by the Region. The protected area extends in the plains, from where the Trebbia River flows into the Po River (just north of Piacenza) up to upstream of Rivergaro, for a total area of 4,049 hectares. The environment is typically fluvial, with a bed of pebbles, very large and heavily influenced by seasonal water flow, which sees periods of prolonged drought, with the river divided into a thousand dynamic rivulets, alternating with rainy phases where the water body becomes compact, laps and submerges the riparian thickets of willow shrubs, which in fringe areas and deeper grounds give way to patches of trees. These are environments of relevant natural value, important points of reference for migratory birds.





the village, you reach the entrance of already rode on during the first leg.

The Carrega bike path unfolds in a the park, at the end of the side street typical forest landscape and you may via Conventino. A strip of asphalt skirts ride on it all year round, even in the around the Forest of Capannella and hottest summer, thanks to the preva- goes uphill with two hairpin bends to lence of cool and shady stretches. We the straight road where you turn right are at about fifteen kilometres south onto a dirt road that leads quickly to of Parma, on ancient river terraces the Casino dei Boschi, a magnificent between Baganza and Taro that have residence of the Dukes of Parma nesalways been covered with forests of tled in a nineteenth century gardengreat natural value as well as historipark that now houses the visitor centre cal, touristic and recreational signifi- of the park. You proceed southbound, cance. These are the ancient hunting still on asphalt but in an environment grounds of the Farnese family, the which becomes more and more that Bourbons and then finally (in the early of a forest, up to the 300 metres in Carrega Princes. The Woods are compoint" of our itinerary. From this point posed of mixed deciduous forests to onwards you'll ride downhill between which, over time, exotic species have chestnut forests until Talignano from been added for ornamental purposes, where you can reach the Romanesque mainly conifers. A special feature is the Pieve di Talignano (and from there posunique beech forest planted in 1828 by sibly link up to the Ciclovia Taro). Alter-Marie Louise of Austria with specimens natively, if the soil is dry, you can take taken from the Parma Apennines. The the MTB trail through Piana Marchesi route starts from the Collecchio rail- and the picturesque Lake Svizzera way station and, once you've crossed to reach via Conventino, which you

Carrega Woods regional park: Angelo Vanini Taro regional river park: Michele Zanelli natural reserve "Detention basin of the Secchia River": Giuliano Pozz Sassi di Roccamalatina regional park:

Regione Emilia-Romagna Servizio Parchi e Risorse forestal Viale della Fiera 8 - 40127 Bologna

Editorial coordination

Tel. (+39) 051 5276080 Fax (+39) 051 5276957 segrprn@regione.emilia-romagna.it http://ambiente.regione.emilia-romagna.it/ ambiente/parchi-natura2000/

Aree protette dell'Emilia-Romagna

Enzo Valbonesi, Monica Palazzini and Maria Vittoria Biondi Sandro Bassi

Translation Russell Bekins and Silvia Rambald

Cover photo Milko Marchetti

Maps - Route mapping: Francesco Corte with Fabrizio Colacino

Largo Ghibellini 17, Pavullo (MO) www.studiounidici.net

rebbia regional river park: Adalgisa Torselli, Gabriele Santacroce Stirone e Piacenziano regional river park: Stefano Porta, Sergio Tralongo

Giovanni Savini Monte Sole regional historical park Riccardo Bassi Abbazia di Monteveglio regional park Filippo Gardini, Raffaella Leonelli Gessi Bolognesi e Calanchi dell'Abbadessa regional park: Enrico Angelini, Lucia Montagni Vena del Gesso Romagnola regional park: Luca Catani, Massimiliano Costa Provincia di Modena: Roberto Or Servizio Parchi e Risorse forestali

Antonella Lizzani, Stefania Vecchio

Fabio Formentin, Paola Bassi

FIAB-Federazione Italiana Amici della Ricicletta: Umberto Royaldi

Servizio mobilità urbana e trasporto locale

Claudio Pedroni. Graphic design and lavout Francesca Palladini - StudioUndia Largo Ghibellini 17, Pavullo (MO) www.studioundici.net

La Tipolitografia Salsese S.C.a.R.L. Via G. Magnaghi,1 43039 Salsomaggiore Terme (PR) www.tipografiasalsese.it











TECHNICAL DATA TRAVEL TIME: half day ADDITIONAL INFORMATION:

PROTECTED AREAS: Carrega Woods Regional Park

Length: about 20 km (including the detour to Talignano) **GRADIENT**: 200 m

DEGREE OF DIFFICULTY: low if one is always on the main path, almost all paved, average if you make variants on forest roads (not recommended after heavy rains because of the mud)

parchiemiliaoccidentale.it www.parchidelducato.it NOTES: At the Casino dei Boschi

there is a mountain bike rental managed by the park.

Park centre "Casinetto"

Via Olma 2, Sala Baganza,

Tel. (+39) 0521 836026

info.boschi-carrega@



CARREGA WOODS REGIONAL PARK



A refined atmosphere, historic and noble, even if sometimes decadent, surrounds the park, the first to be established in the Emilia-Romagna region in 1982. The protected area, spread over 1,270 acres, is an enchanting mosaic of forest (one of the few left in the foothill areas of the region), vast glades, scenic lakes, glorious noble mansions adorned with romantic parks, shady valleys, ravine basins, cultivated fields. The Carrega Woods retain the imprint attributed to them first by the ducal families and then by the Carrega family, starting from the second half of the '700 until the first decades of the '900. The abundant wildlife that inhabited the ducal game sanctuaries is still one of the greatest assets of the protected area. The most representative animal is the roe deer, which is housed in a particularly favourable environment for the alternation of woods





This is a copybook itinerary. It includes a destination for excursions and hik a sensational start through the historic ing. From the Modena railway station city centre of Modena (the wonder- you reach the Via Emilia and follow it ful Piazza Grande is a UNESCO World to the west. Beyond the gates of the Heritage Site), an approaching route city you follow a path along "minor" along bike lanes or small roads with streets until you cross the Secchia with very little traffic, a possible detour the beautiful bridge "Barchetta". On the (Campogalliano), and a destination of opposite shore you can make a detour exceptional natural value: the Reserve to the centre of Campogalliano or you "Detention Basin of the river Secchia." may reach the detention basin from (Riserva Naturale Orientata Cassa di 💮 the Santuario della Sassola. This area esnansione del fiume Secchia). This offers at least three different types of itinerary also includes Rubiera, where you can admire the ancient Ospitale, the reeds along the banks, and the the historic city centre and the Roman- expanses of water, even with marsh esque church of San Faustino. The vegetation. The proposed cycle route is detention basins (dammed basins with 8 kilometres of perimeter and a flooda- you to take in the whole habitat of the ble surface of about 200 hectares) were begun at the end of the 70s as a plete tour of the riverbanks, pleasantly device for "hydraulic safety" to regulate enriched with some detours and stops the floods of the river Secchia. Over for contemplation and bird-watching, time they have acquired other quali- one of the big attractions of the entire ties: scenic landscape views, habitat reserve

for nesting birds and, last but not least,

CICLOVIA DELLA MEMORIA

despite (actually, for some people

because of) the significant physical

This is a very rewarding itinerary you visit, and then you ride up to San

effort required, due to the gradient, the backbone of the route. Leaving

the relative length of the route and the behind the often-muddy stretches of

recurring presence of muddy stretch- clay, you'll reach the sandstone forma-

es. The place has features of obvious tions of Monte Sole. You'll bypass the

ish church of Panico, which we suggest di Venola, where you take the train.

Silvestro, on the ridge between Reno

and Setta, which in practice will mark

CICLOVIA DEL SECCHIA

environments: the woods of a plain, fully representative, because it allows protected area. It consists of the com-

route to 38 km according to the **GRADIENT:** negligible **DEGREE OF DIFFICULTY:** low. The inland route is within the reach of everyone. The one from Modena

TECHNICAL DATA

Natural Reserve "Detention Basin

LENGTH: from 25 km in the shortest

PROTECTED AREAS:

of the Secchia River"

may present some discomfort due to

car traffic and the lack, although in a

Home of the reserve c/o The Ospitale

RNSecchia@parchiemiliacentrale.it

few places, of a sheltered cycle lane

TRAVEL TIME: one day

Via Fontana 2, Rubiera

Tel. (+39) 0522 627902

Cell (+39) 348 5219711

www.parchiemiliacentrale.it

ADDITIONAL INFORMATION:

NATURAL RESERVE "DETENTION BASIN OF THE SECCHIA RIVER"

Spread over 255 hectares, the reserve was established in 1996 on an environment created artificially in the late 1970's for flood safety reasons. Two large basins can receive floodwaters of the Secchia River in order to "lighten" its flow and avoid overflowing in downstream areas. The water level varies depending on the season and climate, but remains within a few metres. The large basins are interrupted by stretches of land and little islands periodically inundated and colonised by vegetation. Abundant birdlife finds refuge here: herons, little egrets, night herons. The high embankments, developed for 8km around the basins are covered with heterogeneous vegetation, ranging from patches of reeds, to poplars and border willows. Also interesting is the dense riparian forest in the bed of Secchia, consisting of several hydric species, both native (willow, poplar, alder) and exotic (tree of heaven, black locust and American maple).



TECHNICAL DATA

PROTECTED AREAS: Monte Sole Regional Historical Park LENGTH: 25 km

GRADIENT: 550 m ascent and 500 m

DEGREE OF DIFFICULTY: medium to high, varying according to the season (presence of stretches that besides being steep, may also be muddy)

TRAVEL TIME: one day ADDITIONAL INFORMATION: Park visitor centre Via Porrettana Nord 4, Marzabotto Tel. (+39) 051.932525 Fax +39 051 6780056 info.montesole@enteparchi.bo.it www.enteparchi.bo.it



MONTE SOLE **REGIONAL HISTORICAL PARK**

Established in 1989, the Regional Historical Park of Monte Sole is perhaps the one that stands out the most from the panorama of regional protected areas, because of its historic character all of its own. It retains a painful memory that is both a testimony of events and a warning that the facts here occurred must not be repeated ever again. That said, there are nevertheless interesting natural and environmental characteristics, such as the cliffs with holm oak and heather, meadows with orchids, the relic clumps of Scots pine, the overall heritage of rich flora, the wealth of ungulates and birdlife, as well as the confirmed presence of the wolf. An excursion whose underlying themes are the places of massacres is an unforgettable experience. Those who have not experienced it find it hard to believe that gutted buildings, tombstones with long lists of unfamiliar names, and the tale of events of seventy years ago can arouse such and so many emotions, yet the park exists precisely for this purpose.



CICLOVIA DEL PARCO DEI SASSI

This route requires considerable effort, take the road of the same name until due to both its length and gradi- the unmistakable fork at 307 m of altient, but it may be shortened a little tude, from where you climb up switchin case of need. Everything revolves backs up to Pieve di Trebbio. You'll around the Sassi, sandstone pinnacles then arrive in Castellaro and Borgo dei emerging in the landscape and almost Sassi, dominated by sandstone pinnaalways visible in the centre of our ring cles that are the heart and the main iourney. Curiously similar to the Greek attraction of the park. After the ontion-Meteora, in addition to their geomoral walk uphill to the highest of them, phological value, the Sassi also retain you go back to the junction of Castelflora and fauna peculiarities: suffice it large to reach, on asphalt, the village of to mention the wallcreeper, the rare Roccamalatina. From here you have cave salamander found in some natu- two options. You can climb to Montecral cavities, or birds of prey nesting orone; another medieval hamlet neson the rocks like the peregrine falcon. You should also not miss a visit to the in view of the Sasso di Sant'Andrea. Pieve di Trebbio, near the park visi- Alternatively, you can immediately tor centre "The Fontanazzo". The little undertake the circumnavigation of the church retains the Romanesque struc- valley of Mulino della Riva, traversing ture and several original stone sculptural elements, despite the heavy res- Castellino delle Formiche and a panotoration of the early 1900s. From the ramic view towards the Sassi. From Vignola railway station you reach the here, passing through Sant'Apollonia, boundaries of the park riding along the you ride downhill to the fork at 307 m Nature Trail of the Panaro valley bot- of altitude you already touched on the tom. After crossing Ponte Casona you first leg, and you return to Vignola.

CICLOVIA DEI GESSI DI GAIBOLA

dolines (large funnel-shaped hollows,

This is a relatively short foothill itin- Idice Stream. Otherwise you climb up

erary with climbs that should not be directly toward Gaibola, on a steep and

underestimated. After departing in soon dirt road that reaches the karst

an urban environment you reach the environment of the Gessi, riddled with

gates of the park, characterised by an dolines. The terrain here is forest-cov-

uncommon rock, the Gypsum, and the ered with spectacular spring blooms of

related karst environments moved by geophytes (snowdrops, scilla, dogtooth

which host the classic swallow-hole of the Buche di Gaibola, and then of

cave on the bottom), groves, formerly Ronzana and Inferno, you reach the

cultivated fields and small rocks. There asphalted via dell'Eremo, which shortly

is also the river environment, repre- after, to the right, leads you to the bot-

violet). After skirting the large dolines

tled among chestnut trees and fields along the winding road that reaches

REGIONAL PARK

SASSI DI ROCCAMALATINA

TECHNICAL DATA

LENGTH about 50 km total

GRADIENT: 550 m uphill and

DEGREE OF DIFFICULTY: high

but the pavement of the route

is almost always good)

Sassi di Roccamalatina Regional Park

(length and gradient are not negligible,

PROTECTED AREAS:

the same down

The centrepiece of the park, both in topographical sense and in terms of landscape and geomorphological peculiarities, is the complex of the Sassi: Oligocene sandstone pinnacles, with typical botanical and animal species. The park, halfway between the hills and mountains, covers an area of 2,300 hectares. The "gradual surfacing" of the spires is due to differential erosion that has dismantled more quickly the underlying soft clay. The morphologies are natural but sometimes reworked by man over the centuries, from the early medieval fortifications, as in the case of "spiral flights of steps, cisterns, storage rooms, caves, ovens and even large rooms ... ". The natural caves are a different story: small cavities created by corrosion, though limited, exerted by the water on the calcareous component of sandstones. The sandstones of the Sassi are the undisputed reign of birds of prey such as the peregrine falcon, historically linked to these inacces-

TRAVEL TIME: one day

Via Pieve Trebbio 1287

Tel. (+39) 059 795721

Roccamalatina of Guiglia

ADDITIONAL INFORMATION:

Park visitor centre "The Fontanazzo"

parcosassi@parchiemiliacentrale.it



TECHNICAL DATA

PROTECTED AREAS:

Gessi Bolognesi e Calanchi dell'Abbadessa Regional Park LENGTH: 21 km (with the deviation to the WWF Molino Grande River Oasis)

GRADIENT: 200 m

DEGREE OF DIFFICULTY: medium (there is a steep uphill stretch on dirt road, but it's not prohibitive)

Via Jussi 171 Tel (+39) 051 6254811 www.enteparchi.bo.it

TRAVEL TIME: half day ADDITIONAL INFORMATION:

CICLOVIA DEI GESSI

This is a long excursion with some cial road up to Case Varnello, beyond

gradients, but it may be shortened in which you turn on the municipal road

various ways if necessary. It winds pri- via Rontana and, soon after, towards

marily on payed roads with little traf- the visitor centre Ca' Carnè. The envi-

fic and, if the soil is dry, you can divert ronment becomes more wood and

through some variations on the trail. karst, with outcrops of gypsum, which

The naturalistic attraction of this itin- display magnificent erosions. From Ca'

the gypsum. This stone is the protago- now a bit distant from the gypsum

nist of unusual karst landforms, and outcropping, to reach passo della Val-

the substrate for a qualitatively rich letta, from which you descend quickly vegetation cover, Mediterranean on to Zattaglia. Here you can take a sec-

the south facing slopes and wooded ond ring route that goes around Monte

on the north. From the Brisighella rail- Mauro, the main peak of the Vena del

way station you go up to the provincial Gesso and karst area of wild beauty.

road heading to Riolo Terme, touching On the north side you'll also cross a

the Rocca and the Sanctuary Montici- strip of clay with traces of the unre-

no. From here a spectacular and more alistic reclamation works attempted challenging variant splits off, cross- during the Fascist period. After riding

ing the "Museo Geologico all'aperto downhill to the Sintria valley floor, you

del Monticino" (Outdoor Geological pass through the gypsum promontory

Museum of Monticino). This route, "passo del Gatto", crossing yet another

which follows the enormous trench of area of dolines and karst groves, and

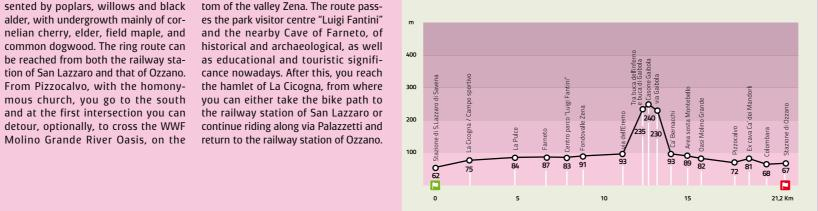
an abandoned quarry, is feasible only finally coming out on the provincial

when the soil is dry. If you decide not road Riolo-Brisighella.

to take this detour, keep to the provin-

here are many caves of great speleological and arc

Park centre "L. Fantini " loc. Farneto - San Lazzaro di Savena info.parcogessi@enteparchi.bo.it



GESSI BOLOGNESI E CALANCHI DELL'ABBADESSA REGIONAL PARK

Established in 1988 on an area of 3,421 hectares (more than 1,377 hectares of contiguous area), the Parco dei Gessi Bolognesi e Calanchi dell'Abbadessa (Park of the Bolognese Gypsums and Gullies of the Abbadessa) protects a karst area and an adjacent portion of clays. Both areas are interesting in geomorphological, botanical and landscape terms, yet the first appears to be more peculiar because of the numerous outdoor and underground karst phenomena. It is sufficient to mention the more than 150 caves, large and small, generally accessible only to organised speleological groups. These are a treasure of inestimable scientific and ecological value due to the presence of about fifteen species of bats. The area of the Calanchi dell'Abbadessa encloses the wilderness, almost desert, and characterised by steep slopes with very little vegetation: an environment populated by different species of amphibians, reptiles, birds of prey and



CICLOVIA DI MONTEVEGLIO

This is a hill itinerary with some gra- the abbey through a short but intense dients, but it's easy (it's all on asphalt) and in an ideal environment made of groves interspersed with fields and, in and environmental features. After some areas, with gullies. Hub and heart of the park, as well as the excursion. is the Abbey of Santa Maria di Monteveglio, which provides the protected area with its name and identity. It is a up area, you'll get back on the route, Romanesque church, which still retains the original architecture (even if the restoration works carried out between 1927 and 1931 included some arbitrary reconstruction). With its mass of red brick, its surrounding cypresses and its picturesque location at the end of a guiet hamlet, the abbey also has an unmatched view of the landscape. The route starts from the Bazzano railway station and, once you've crossed the historic centre of town (with the Rocca and its not-to-be-missed museum, rich with archaeological finds), you'll arrive at the boundaries of the park via small secondary roads. After bypassing the village of Monteveglio by closing the ring a couple of kilometres riding along the bike path, you reach from Bazzano.

climb. The abbey is worth visiting for its interesting historical, architectural going back down along via Abbazia to the park visitor centre, located in the beautiful San Teodoro meadows at the gates of Monteveglio's new builtwhich is initially parallel to the stream Ghiara of Serravalle and then climbs from the south side of the park along paved roads with very little local traffic, and in a pleasant country setting. The climb ends in the vicinity of the ridge which separates the valley of the Rio Paraviere from the valley of the Rio Marzatore at around 300 metres above sea level, from where you'll start riding downhill among mixed broadleaved woods (oak, hornbeam, maple) and small cultivated fields with cherry and walnut trees. Once you've reached Tagliolina you ride along the shady valley bottom of the Rio Marzatore,

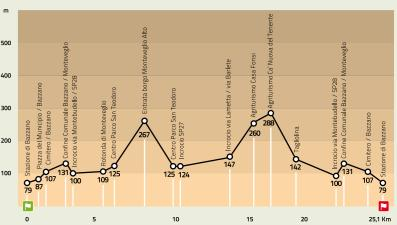
TECHNICAL DATA

same down

PROTECTED AREAS: Abbazia di Monteveglio Regional Park LENGTH: about 27 km, including the detour to Monteveglio Alto **GRADIENT:** 380 m uphill and the

DEGREE OF DIFFICULTY: easy (total absence of dirt and/or muddy stretches; there is a climb with some very steep yet not problematic

www.enteparchi.bo.it



TRAVEL TIME: half day (excluding

breaks and the visit to the abbev)

info.parcoabbazia@enteparchi.bo.it

ADDITIONAL INFORMATION

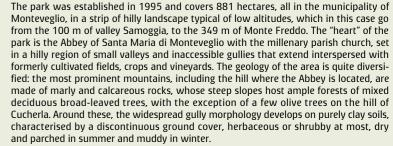
Via Abbazia, 28 Monteveglio

Park Centre "San Teodoro"

Tel. (+39) 051 6701044

www.parcoabbazia.it

ABBAZIA DI MONTEVEGLIO **REGIONAL PARK**





TECHNICAL DATA

PROTECTED AREAS: Vena del Gesso Romagnola Regional

LENGTH: about 30 km (21 Km if you ride only the first loop)

GRADIENT: 900 m total **DEGREE OF DIFFICULTY:** high if you follow the complete itinerary, due to

the gradient and the length; middle if you cut the loop to Monte Mauro. The stretches on clay soil are variants feasible only in the dry season.

the whole journey; half a day if you cut the loop to Monte Mauro. ADDITIONAL INFORMATION: Visitor centre and refuge Ca' Carnè food service and guesthouse Tel (+39) 0546 81468

tours and cave tours

Teaching activities and tours, guided

TRAVEL TIME: a day if you make

Tel (+39) 0546 80628 parcovenagesso@cert.provincia.ra.it www.parcovenadelgesso.it



VENA DEL GESSO ROMAGNOLA REGIONAL PARK

Spread over 6.000 hectares, the park features over 2.000 hectares of gypsum outcrop. and is the most important karst area of Emilia- Romagna, with over 220 natural cavities already known and detected, plus others that are being explored. The protected area, which for its outstanding natural beauty has been the target of scientific exploration since the nineteenth century, presents a wide variety of environments and valuable refuges for animal and plant species, some of which rare. On the cliffs facing south are habitats of the Mediterranean type, with thickets of holm oak and turpentine trees, as well as "carpets" of helichrysum, thyme and even succulents, "fat plants" of the genus Sedum. On the northern slopes, on the other hand, we find dolines and ravines with a cool-moist microclimate that host plants which love the cold, and actual floristic and faunal relics of much higher altitudes. The extraordinary fauna patrimony of the area is especially interesting due to the presence of bats (there are several wintering and







