

## **SubCoast**



**Building services for monitoring hazards** 

from ground subsidence in coastal lowlands



Rob van der Krogt

### EuroGeo, 15th June 2012, Bologna



















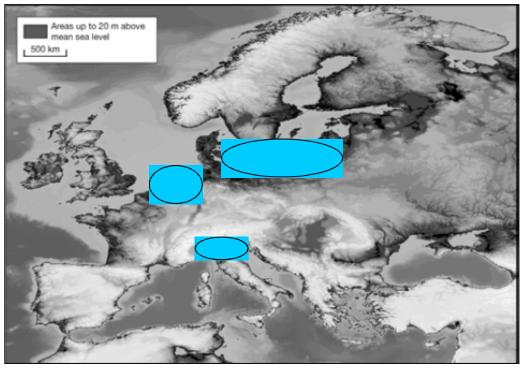








FP7 project to demonstrate GMES downstream (satellite) services for monitoring and forecasting subsidence hazards in coastal areas in the EU

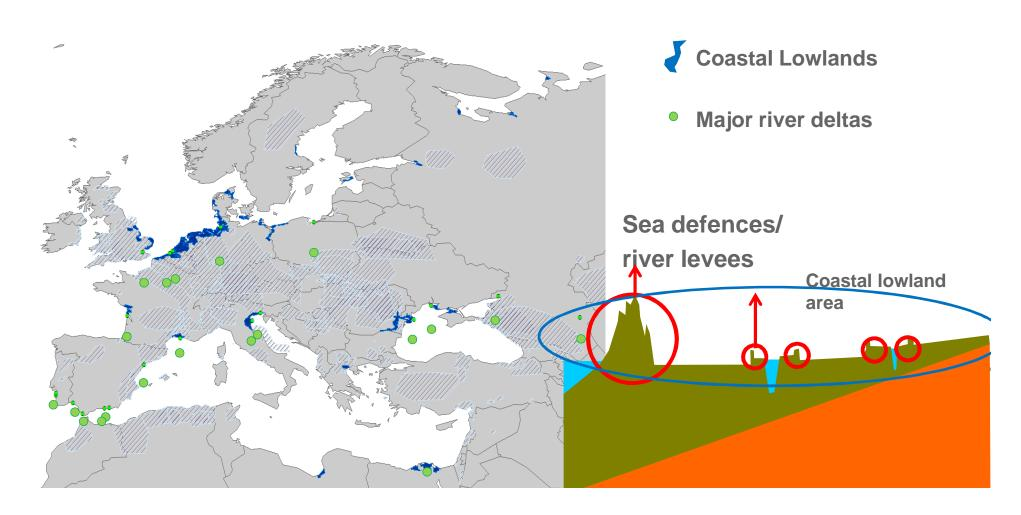


- Project 4.1 MEUR
- Start: April 2010
- End: November 2013
- 12 partners, 7 countries
  - 5 geological surveys
  - 3 commercial data processors
  - 3 geomatic research institutes
  - 1 value adder



## SubCoast: Scope

- Coastal Lowlands prone to flooding and subsidence
- Flood defences in coastal lowlands prone to subsidence





#### Causes of subsidence in coastal lowland areas


Compaction Oxidation ground water extraction, etc.



'Deep' instability Mining, oil, gas extraction, etc.











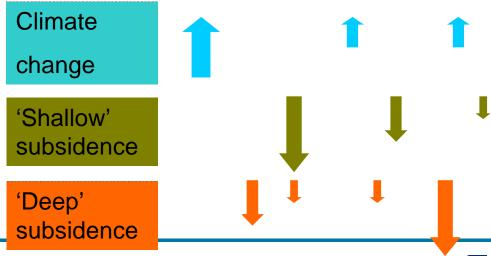




# Toastal Lowland Subsidence and Flood Defence

#### **Increasing Flood Risk through combination of:**

- Sea level rise (Climate Change)
- Ground subsidence
- (in-)Stability of flood defences























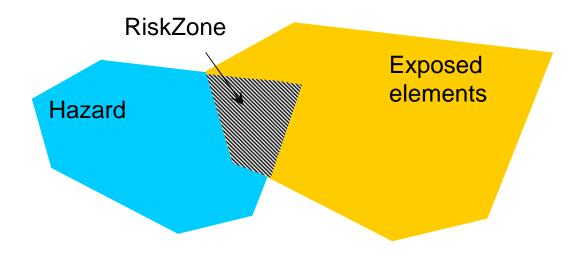




#### In terms of INSPIRE:

#### Risk zone:

Coincidence (natural) hazard and (vulnerable) exposed elements









Hansje Brinker Dijkmonitoring

















#### Subsidence (+ SLR)

#### causes:

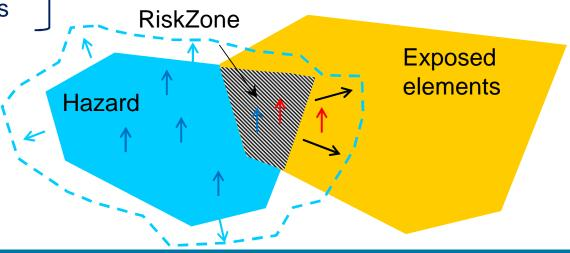
Increase of hazard area

Increase of hazard probability

Increase of risk zone

Increase of consequences

→ Increase Flood Risk























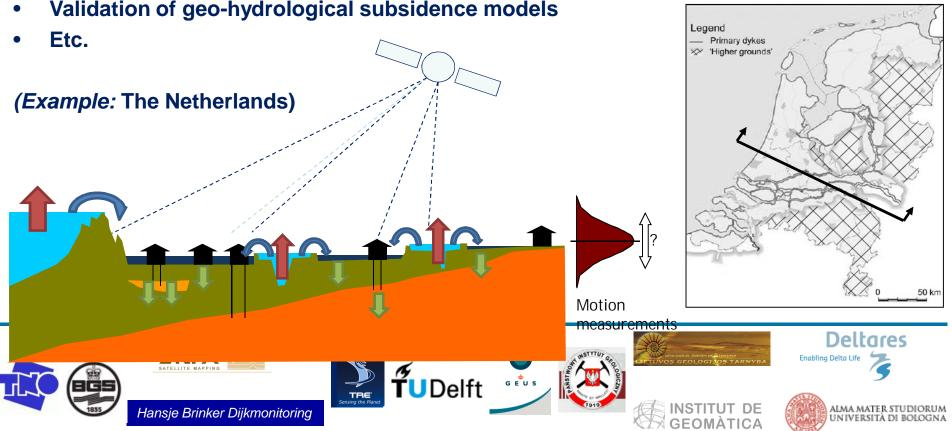


#### **Role of EO techniques:**

(PSI, combined with leveling, GPS, geological data,...)

- Area wide subsidence monitoring
- **Monitoring flood defences**


Validation of geo-hydrological subsidence models







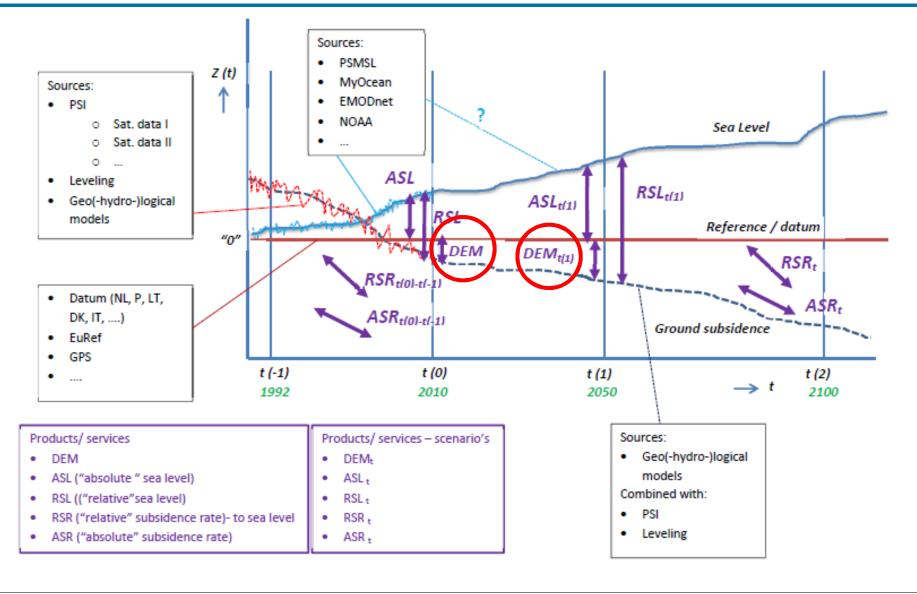


















"Core" Service: 

other services can be derived

"Delta-DEM" or "•-DEM": Elevation as a function of time, at high precision and high resolution scale (DEM= Digital Elevation Maps)

#### Including:

- Ground motion/ subsidence forecasts
- Connection to geodetic reference systems



## Subcoast services



#### Potential applications and users:

#### **Applications (Terrafirma, SubCoast)**

Flood plain PSI wide area maps

Flood plain local subsidence maps

Flood defence monitoring product

Advanced subsidence modelling products

Relative sea level rise maps

+ subsidence forecasts

. . . .

#### **Potential Users**

Diverse departments from local and regional authorities

Water boards

Diverse national governmental departments

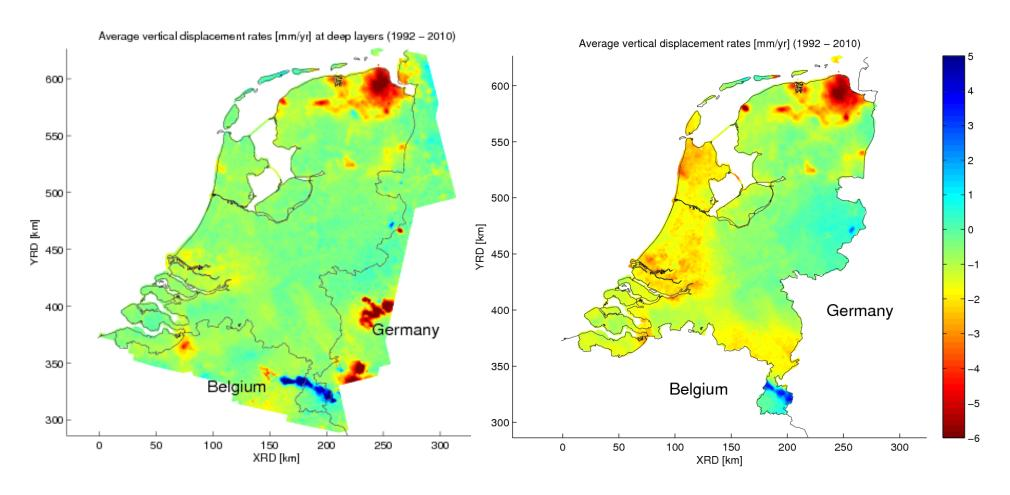
European Agencies and DG's

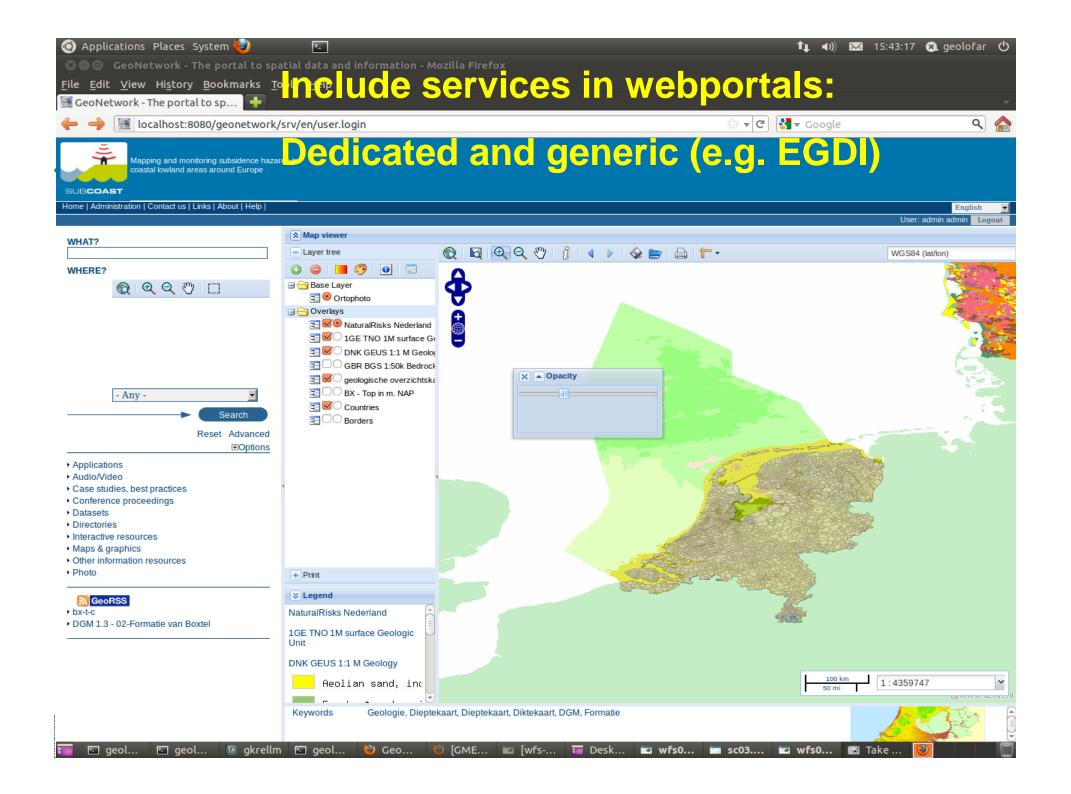
Research institutes

→ Poster Presentation
Univ. Bologna; Deltares

- EO-applications are in many cases <u>intermediate products</u> within <u>workflows</u> of end users
- Valid applications need knowledge of <u>objectives and workflows</u> of users

# Example: Nation wide subsidence map of the Netherlands



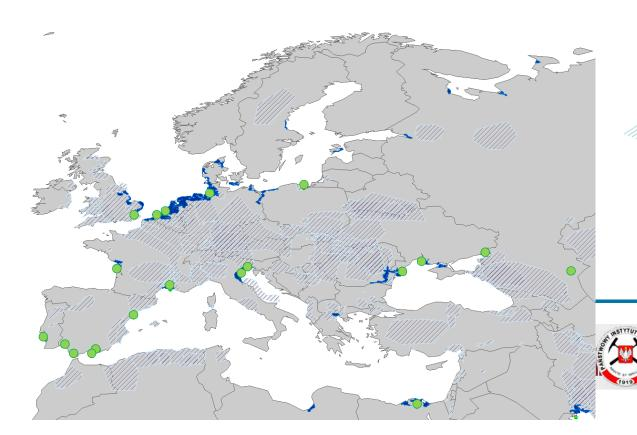




# Proceeding / Sustainability

#### **Determine areas of interest/ potential risk zones:**

- Coastal lowland areas: flood plains & flood defences
- Flood prone areas/ plains along rivers





Major river deltas

Flood prone river areas









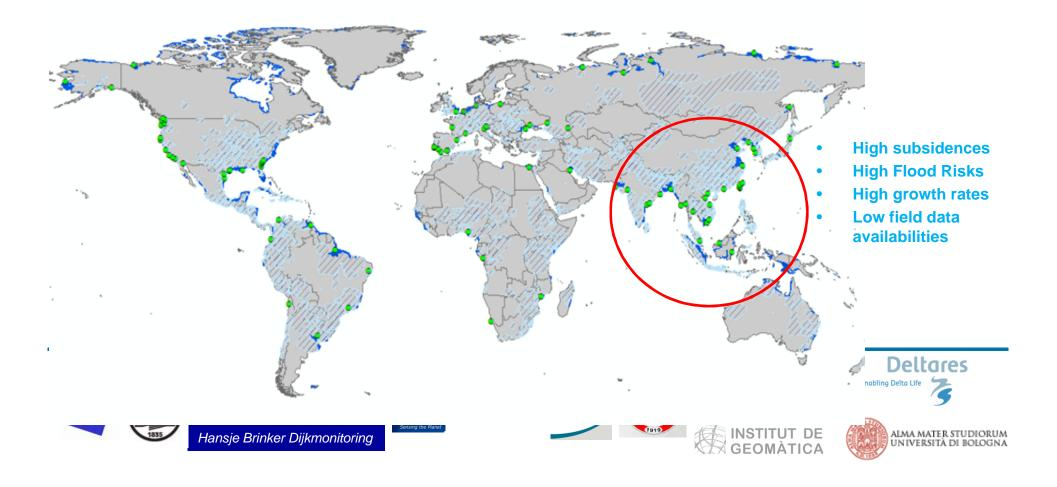
Deltares



# Proceeding / Sustainability

#### **Determine areas of interest/ potential risk zones worldwide:**

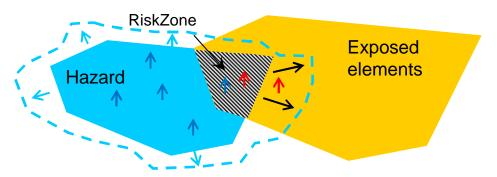
Europe 'pilot area'; real interest for SE-Asia and other areas?





# Proceeding / Sustainability

- Subsidence mapping in every potential risk area where PSI available
- Add inland river plain pilots
- Select real areas of interest
- Incorporate EO-services in users workflows



#### Long term perspective:

Automated sufficient resolution/ sufficient frequency subsidence monitoring; public portals with data, model and map services, worldwide

Terrafirma à SubCoast/ PanGeo à .... à ....


























# www.subcoast.eu www.terrafirma.eu.com



#### Thank you for your attention

TNO / Geological Survey of the Netherlands Rob van der Krogt

"That's subsidence Sir Bryan - The charts are over here."

"That's subsidence Sir Bryan – The charts are over here."