



PROPOSAL OF THE

EVAPORITIC KARST AND CAVES OF NORTHERN APFININES

FOR INSCRIPTION ON THE UNESCO NATURAL WORLD HERITAGE LIST



INFORMATION INFORMATION

Ministry of the Ecological Transition /

Ministero della Transizione ecologica

Emilia-Romagna Regional Administration - Department for mountains, internal areas, spatial planning, equal opportunities /

Regione Emilia-Romagna - Assessorato alla montagna, aree interne, programmazione territoriale, pari opportunità

Specialized coordination

Stefano Furin,

Cesare Micheletti & Loredana Ponticelli

Nomination editing, management strategy, web-GIS and cartography, layout & graphic design

A² studio srl, Trento (TN) - I Dolomiti Project srl, Feltre (BL) - I

Acronym Legend

Emilia-Romagna Region RER

MITE Ministry of the Ecological Transition

FSRER Speleological Federation of Emilia-Romagna Region Speleological and Paletnological Group "G. Chierici" (RE) GSPGC

GSB USB Speleological Group & Union of Bologna IUCN International Union for Conservation of Nature

WH World Heritage

component site (or component part of the serial site) C.S.

Cover photo

Stream bend in the resurgence of Rio Basino cave. CS 5c, Vena del Gesso Romagnola - Monte Mauro © 2008 Piero Lucci

Date

February 2023



All texts, data, tables, photo, illustrations and diagrams contained in the Nomination Document are distributed under a creative commons 4.0 licence.

Recommended citation

Emilia-Romagna Region (ed.) 2023: Supplementary Information to the Nomination Dossier 'Evaporitic Karst and Caves of Northern Apennines' for inscription on the UNESCO Natural World Heritage List. Bologna - ITALY.

IMPRESSUM

General Coordination

Emilia-Romagna Regional Administration - General directorate for territorial and Environmental Care

- Paolo Ferrecchi (General Director)
- Sergio Monti (Director of Department for geology, seismic and soil survey)
- Gianni Gregorio (Director of Department for Protected areas, Forestry and Mountains development)
- Marco Pizziolo, Giovanna Daniele, Mauro Generali, Alberto Martini e Silvia Messori (organizing secretariat)

Technical-scientific Working Group

Università di Bologna - Alma Mater Studiorum

Dipartimento di Scienze Biologiche, geologiche e ambientali;

- Paolo Forti, with contributions of Jo De Waele Karst
- Federico Fanti Paleontology

Dipartimento di Scienze dell'Educazione "Giovanni Maria Bertin"

Stefano Piastra - History, human geography and archaeology

Università degli Studi di Modena e Reggio Emilia

Dipartimento di Scienze Chimiche e geologiche

Stefano Lugli - Geology, karst, paleontology, proof reading

Soprintendenza Archeologia Belle Arti e Paesaggio Città Metropolitana di Bologna e Province di Modena, Reggio-Emilia, Ferrara

· Chiara Guarnieri, Leonardo Marinelli (retired), Monica Miari - History, human geography and archaeology

Soprintendenza Archeologia Belle Arti e Paesaggio Province di Ravenna, Forlì-Cesena, Rimini

Valeria Bucchignani, Barbara Marangoni, Massimo Sericola - History, human geography and archaeology

Parco Nazionale dell'Appennino Tosco-Emiliano

• Alessandra Curotti, Stefano Furin - Parks, maps, laws and planning

Regione Emilia-Romagna

Servizio geologico, sismico e dei suoli

• Marco Pizziolo, Mauro Generali, Alberto Martini - Parks, maps, laws and planning

Servizio aree protette, foreste e sviluppo della montagna

• Monica Palazzini Cerquetella, Stefano Bassi, Emanuela Caruso, Silvia Messori - Parks, laws and planning Servizio pianificazione territoriale e urbanistica, dei trasporti e del paesaggio

• Michela Grandi, Alessandro Roncato (retired) - Maps, laws and planning

Servizio patrimonio culturale

- Giovanna Daniele Coordination, Laws and planning
- Alessandro Alessandrini (retired) Biology, Nature conservation

Servizio innovazione digitale, dei dati e della tecnologia

• Giovanni Belvederi – Maps

Servizio attrattività e internazionalizzazione

• Maura Mingozzi - Laws and planning

Ente di gestione per i parchi e la biodiversità - Delta del Po

Massimiliano Costa – Coordination, Biology, parks, laws and planning

Ente di gestione per i parchi e la biodiversità - Emilia orientale

• David Bianco - Biology, parks, laws and planning

Ente di gestione per i parchi e la biodiversità - Emilia centrale

· Valerio Fioravanti, Fausto Minelli - Parks, laws and planning

Ente di gestione per i parchi e la biodiversità – Romagna

Nevio Agostini, with contributions of Lorenzo Cangini, Oscar Zani - Parks, laws and planning

Federazione Speleologica Regionale dell'Emilia-Romagna

 Massimo Ercolani, with contributions of Piero Lucci, Paolo Grimandi, William Formella (†), Garibaldi Sansavini, Federico Cendron, Veronica Chiarini, Luca Parisi - Karst

With contributions of:

- Fausto Bonafede, Michele Vignudelli Biology
- Marco Sami Paleontology

IN.	TERIM REPORT	5
A.	VALUES PROPOSED UNDER CRITERION (VIII) 1.a b c d e Clarification on comparative analysis methodology	13 14
	3. More details on the attributes listed for criterion (viii)	16
В.	INTEGRITY 4.a Brief description of caves and evaporitic outcrops surrounding the nominated property 4.b Potential merging of separate component parts and expansion of buffer zones	
C.	PROTECTION AND MANAGEMENT 5.a The protection of the geo-sites and geological values in the protected area laws 5.b Maps (and related GIS shpfiles) of the key geo-attributes and the protective designations 5.c Maps (and related GIS shpfiles) of the prohibited activities	22
	6.a The timeframe for the management structure implementation 6.b The Monte Tondo quarry issue	242626
D.	NUMBER AND AREAS OF NOMINATED COMPONENTS PARTS 7. The numbering criterion	31



citation or reference to ND documentation (document, paragraph, page)



all $\underline{\text{Supplementary Information}}$ and all digital documents of the nomination form (including vector files of the core and buffer zone boundaries) can be found in the attached DVD

TABLE OF CONTENTS

INTERIM REPORT

This Supplementary Information (SI) is the result of discussions among experts from the Ministry of the Environment, the technical-scientific committee of the nomination, the Appennino Tosco-Emiliano National Park, and the Emilia-Romagna Region. In addition, in order to better develop the contents and methodology of the SI, there was a specific conference call meeting with the IUCN assessment coordination.

The sequence of the SI follows the logical order of the requests contained in the interim report of the IUCN WH Panel. Each explanation is preceded by the corresponding IUCN request, shown in a blu box.

A. VALUES PROPOSED UNDER CRITERION (VIII)

1. The Panel would be grateful if the State Party could provide the full comparative analysis that underpins the analysis presented in the nomination dossier, if available, and explain (a) the benchmarks and rationales for determining the selection of the different categories of significance (1 star – present, 2 stars – significant, 3 stars – very significant), (b) the scoring system adopted for each category, (c) the relative significance of each category in defining potential OUV on the basis of qualitative and semi-quantitative comparisons, (d) the means by which comparative judgements are reached based on the analysis and (e) the extent to which international peer review of the overall comparative methodology has been undertaken. The Panel would be grateful for this to be explained both in relation to the comparison of the nominated property with other locations globally, including the Sivas Basin of Central Anatolia in Turkey, and also in relation to the selection of component parts – for instance, nominated component parts 2, 6 and 7 have been included although the comparative analysis appears to indicate that the attributes of the other nominated component parts are more significant than those of component parts 2, 6 and 7



1.A B C D E CLARIFICATION ON COMPARATIVE ANALYSIS METHODOLOGY

The explanation of the methodology used for the comparative analysis presented in the nomination dossier is divided into two parts in order to respond precisely to the requests in (a), (b), (c), (d) and (e).

In particular:

- the first part summarises the characteristics of the benchmark and the original star-scoring system adopted by grouping the information from the annexes;
- the second part provides a numerical scoring system taking into account specific internationally recognized criteria.

I. THE STAR-SCORE

The comparative analysis in the Nomination Document (ND) was the synthesis of the full analyses provided in the Annexes, Annex 3.2 Comparative analyses, section "A".

The tables in the Annex 3.2 indicated the presence/absence of a given attribute, for example: a single mineral, or speleothem type. The tables provided a detailed review of the international literature and, in some cases, they were the result of direct field work of the ND Authors in the sites. The analyzed attributes were selected according to the criteria presented by Williams, 2008 and by the Operational Guidelines for the Implementation of the World Heritage Convention in 2019, but also taking in account the features compared in general reviews (Madonia & Forti 2003; Forti 2004; Gunn, 2004; Klimchouk et al., 1996; as suggested by Williams, 2008).



• Nomination document (Jusification) § 3.2. ND p.106 -120

The data were split in different annexes as illustrated below:

Group of features	Criteria from	Chapter where data have been presented in detail
Climatic environment and karst style	Williams, 2008	 Annexes, A.3.2 Comparative analisys, page 6: "Evolution of the karst system"; Annexes, A.3.2 Comparative analisys, page 10: "Current climate in the karst sites area"
Comprehensiveness of the karst system	Williams, 2008	 Annexes, A.3.2 Comparative analisys, page 4: "Main geomorphological features in the karst system"; Annexes, A.3.2 Comparative analisys, page 5: "Known speleothems in the karst system"; Annexes, A.3.2 Comparative analisys, page 7: "Known evaporite cave minerals"
Geology and landscape history	Williams, 2008	 Annexes, A.3.2 Comparative analisys, page 6: "Evolution of the karst system"; Annexes, A.3.2 Comparative analisys, page 8: "Minerogenetic mechanisms"; Annexes, A.3.2 Comparative analisys, page 9: "Age of the evaporite deposits"
Contribute of the feature to the OUV	Operational Guidelines	See answer 1.c
How the feature provides a culturally and physically accessible manifestation of the phenomena	Operational Guidelines	"other significant features" rows, synthesis table in the ND, page 108-109
Contribution to the representation of the integrity of the phenomena	Operational Guidelines	All tables in the Annexes, A.3.2 Comparative analysis, described in ND chapter 2 and summarized in the side box of page 109.

The comparative analysis served two purposes: to demonstrate the OUV and to justify the seriality of the nominated property: for this reason, each table in the Annex 3.2 include an analysis of the single component sites and an analysis of evaporitic karst sites worldwide.

The "star" scoring system adopted in table 108-109, described a page 107, was based on the following criteria.

- "present" if the category of attributes is visible in the component site but does not manifest exceptional characteristics (it is however an example of the process in the particular geological and climatic conditions of the site);
- "significant" if the characteristic is present with a high diversity of manifestations of relevant scientific interest
- ★★★ "very significant" if the characteristic is exhibited, in the component site, with manifestations of exceptional scientific or informative value.

To attribute the star-score the following approach was adopted:

- If the component part provide an example of the phenomenon that is easily accessible, assign one star;
- If the phenomena are abundant and at least one of these is of international relevance, add one star;
- If at least one phenomenon is world-unique, add one star;

The assignment of the first star is based on the data presented in the Annex 3.2 or by a presence/ absence check. The assignment of the second and third star is based on the features discussed in chapters 2 and 3.

II. THE NUMERICAL SCORE

An update of the scoring system based on a numerical approach, according to the IUCN panel request, is presented below. The categories and information for the numerical analysis are the same already provided in the Annexes and discussed above. When an attribute is present in the considered area is assigned the value 1, whereas if the attribute is absent or the data is deficient, the value assigned is 0.

The initial result are two tables (Table 1, and Table 2, see below), where all the attributes concurring to a characteristic are summed together.

• Table 1 Comparison among the component parts of the nominated serial property

			THE COMPONENT PARTS PROPERTY THEMES (GROUP OF ATTRIBUTES)	c.s.1 - Alta Valle del Secchia	c.s.2 - Bassa Collina Reggiana	c.s.3 - Gessi di Zola Predosa	c.s.4 - Gessi Bolognesi	c.s.5abc - Vena del Gesso Romagnola	c.s.6 - Evaporiti di San Leo	c.s.7 - Gessi di Onferno
	on-going geological	epigean	karst forms / geomorphology evolutionary typology	7	1	2	16 1	3 15 11 11 2 3 3 0 0 0 2 30 7 7 3 4 3 3 3 2 2 0 0 0 3 1 1 5 0 1 6 2 1 0 1 1 1 1 1 1 1 1 0 0 0 0 0 0 0 0		
	processes in		hydrology (salt springs)	1	0	0	0	0	0	0
			speleothems	7 4 2 16 4 1 2 1 1 0 0 0 4 2 12 27 10 1 2 15 6 2 3 6 1 0 0 0 2 1 2 3 5 0 1 4 4 1 1 1 1 1 1 1 1 1 2 1 2 3 6 3 0 2 16 1 1 1 1 1 2 1 1 1 1 1 3 0 2 16 1 1 1 1 1 2 1 1 1 1 1 3 0 0 0 0 0 4 0 0 0 0 0 6 2 3 6 0 0 0 1 1 1 1 1 1 1 1 1 1 1 1 <	27	30	7	7		
_	landforms,		minerals	10	1	2	15	4	3	3
- >		hypogean	crystal habit	6	2	3	6	3	2	2
	_		diapirism	1	0	0	0	0	0	0
Z	on-going geological processes in the deve- lopment of landforms, and si- gnificant geomorphic or physio- graphic features climate additional values (GROUP OF ATTRIBUTES) karst forms / geomorphology evolutionary typology hydrology (salt springs) speleothems minerals crystal habit diapirism hydrogeology graphic features described for the first tim climate zones evaporite age significant post-depositional phen syn-depositional palaeontology post-depositional palaeontology	hydrogeology	2	1	2	3	3	1	1	
_				5	0	1		16	1	
~	icatures	reference	features described for the first time in the literature	3	0	2	16	2	1	0
<u></u>		climate	climate zones	1	1	1	1	1	1	1
۳ _	additional		evaporite age	1	1	1	1	1	1	1
U	values		significant post-depositional phenomena	0	0	0	16 15 1 1 2 3 0 0 0 0 2 27 30 7 15 4 3 6 3 2 0 0 0 0 3 3 3 4 5 0 16 2 7 1 1 7 1 0 0 0 1 0	0	0	
		record of life	syn-depositional palaeontology	0	0	0		1	0	0
		record of file	post-depositional palaeontology	0	0	0	1	0	0	0
			SUM OF ATTRIBUTES	45	13	28	92	67	30	30

cell values = number of attributes for a given theme

AM		MINATED PR	OPERTY AND TES IN THE WORLD THEMES (GROUP OF ATTRIBUTES)	EVAPORITIC KARST AND CAVES OF NORTHERN APENNINES	SANTA NINFA - SICILY - ITALY	VERZINO - CALABRIA - ITALY	PODOLIA - UKRAINE	HARZ - CENTRAL GERMANY	SORBAS - SPAIN	PINEGA - RUSSIA	KUNGUR - RUSSIA	DARHEDI (BIR AL GANHAM) - ALGERIA	NEW MEXICO - USA	NEUQUÉN - ARGENTINA	PUNTA ALEGRE - CUBA	KAVAJA - ALBANIA	SIVAS BASIN ANATOLIA - TURKEY
			karst forms / geomorphology	19	10	4	2	5	15	9	2	4	7	4	6	8	6
	on-going	epigean	evolutionary typology	morphology 19 10 4 2 5 15 9 2 4 7 A 10 1 1 1 1 1 1 1 1 1 1 1 1 1 1 1 1 1	1	2	1	6									
_			hydrology (salt springs)	1	0	0	0	0	0	0	0	0	0	0	0	1	1
	the deve-		speleothems	34	16	5	2	2	10	1	2	1	4	1	2	0	0
_	lopment of		minerals	22	4	5	12	4	0	3	16	1	1	1	1	0	0
	con-going geological processes in the development of landforms, and significant geomorphic or physiographic features world reference climate c	2	3	2	4	2	1	1	3	1	1						
>		THEMES (GROUP OF ATTRIBUTES) 10 4 2 5 15 9	0	0	0	0	1	0	1								
Z			hydrogeology	4	3	2	1	1	2	1	0	1	1	1	1	0	0
0		world		17	1	2	1	2	1	1	5	0	1	2	0	0	0
R _	pine reatures			23	1	1	1	0	2	0	0	0	2	0	1	0	0
ш		climate	climate zones	2	1	1	2	1	1	1	1	1	1	1	1	1	1
climate climate zones 2 1 1 2 1 1 major stages evaporite age 2 1 1 2 1	1	1	1	1	1	1	1	3									
C	additional values			1	0	1	0	1	0	0	0	0	0	0	0	1	1
		record of life		1	0	0	0	0	0	0	0	0	0	0	0	0	0
		record of file		1	0	0	0	0	0	0	0	0	0	0	0	0	0
			SUM OF ATTRIBUTES	143	41	28	25	22	36	20	32	12	20	13	19	14	20

cell values = number of attributes for a given theme

• Table 2 Comparison among the nominated property and other evaporitic karst sites in the world

Some categories already present in the Nomination Document (see p. 108-109 and 112-113) have been renamed to better match the definition of criterion (viii), namely "on-going geological processes in the development of landforms, and significant geomorphic or physiographic features", "world reference", "major stages of Earth's history", "record of life".

The so-called 'other significant characteristics', originally included in the ND, were removed from the comparative analysis as they were not directly related to criterion (viii).

source data used to populate the tables are included in this document on p. 38-45

Two values: "one-of-its-kind features" and "features described for the first time in the literature" replace the category named "extent of visible phenomenon density" in the Nomination Document, since the original definition could not be easily expressed numerically for areas that do not have a well-defined extension. The numeric values in the two rows are the count of "one-ofits-kind features" and "type-localities" presented in Additional Data 1 and 2 (see boxes alongside).

ADDITIONAL DATA 1:

OUV FEATURES FOR EACH CS

The following lists are the result of the analysis of the provided bibliography (see Annex 7.a of the Nomination Document) and in Calaforra & Forti 2021 Speleothems of Gypsum and Anhydrites Memoria 36 IIS.

CS 1 - ALTA VALLE SECCHIA

one-of-its-kind features

- 1) Poiano Springs: the largest salt spring of Europe (Bottegari 1612)
- 2) Devilline: the only occurrence of this mineral in a cave (Chiesi & Forti, 1985, Calaforra & Forti 2021)
- 3) Clinochlore: the only occurrence of this mineral in a cave (Chiesi & Forti, 1985, Calaforra & Forti 2021)
- 4) Grotta di Monte Caldina: the deepest gypsum cave of the world (Franchi & Casadei, 1999)
- 5) Hypogean bends (Malavolti, 1949)

phenomena described for the first time in the literature in the given locality

- 1) Brochantite (mineral): first description in a gypsum cave (Chiesi & Forti 1986)
- 2) Magnesite (mineral): first description in a gypsum cave (Bertolani & Forti 1986)
- 3) Hypogean bends (Malavolti, 1949)

CS 3 - GESSI DI ZOLA PREDOSA

one-of-its-kind features

1) Palaeokarst cave developed during the Messinian speleogenetic cycle (De Waele & Pasini 2013)

phenomena described for the first time in the literature in the given locality

- 1) Sericolite (mineral): first description in gypsum cave (Santagata A., 1835)
- 2) Mirabilite (mineral): first description in a gypsum cave (Bertolani & Rossi 1962)

CS 4 - GESSI BOLOGNESI

one-of-its-kind features

- 1) Spipola-Acquafredda system: the largest meteoric gypsum cave in the world, over 12 km of mapped galleries (De Maria et al., 2012)
- 2) Chloromagnesite: the only occurrence of this mineral in a cave (Cervellati et al. 1975)
- 3) Different varieties of gypsum crystal habits, some of them the only occurrence inside gypsum caves (Tomba 1957)
- 4) Calcite-gypsum rafts: the only occurrence in the world (Forti 2003)

phenomena described for the first time in the literature in the given locality

- 1) First description of gypsum flowers over gypsum boulders (Forti 1983)
- 2) First description of a new minerogenetic processes giving rise to stalactites and stalagmites consisting of complex aggregates of Fe-Mn minerals in a gypsum cave (Forti & Rossi 1989)

- 3) First definition of a new speleogenetic process in gypsum karst allowing the development of a peculiar type of calcite (Forti 2003)
- 4) First description of calcite blades and of calcite crusts over gypsum (Forti & Rabbi, 1982)
- 5) Candles: first description of a surface karst erosional/ corrosional morphology for a gypsum area (Capellini, 1876)
- 6) Epsomite (mineral): first description in gypsum cave (Laghi,
- 7) Ematite (mineral): first description in gypsum cave (Forti & Rossi 1989)
- 8) First general definition of the mechanisms allowing the evolution of paragenetic galleries in karst caves (Pasini, 1975)
- 9) First description of mirabilite mineral in a gypsum cave (Bertolani & Rossi 1972)
- 10) First description of brushite mineral in a gypsum cave (Forti
- 11) First description of lepidocrocite mineral in a gypsum cave (Forti & Rossi 1989)
- 12) First description of opal in a gypsum cave (Forti & Rossi,
- 13) First description of the speleogenetic role of condensation (Cigna & Forti 1986)
- 14) First description of dolomite as cave mineral in gypsum karst (Forti et al. 2004)
- 15) First description of calcite rootsicles in a gypsum cave (Forti 1996)
- 16) First description of the relationship existing between deviation of speleothems axes caused by earthquakes (Forti & Postpischl 1986)

CS 5A,B,C - VENA DEL GESSO ROMAGNOLA

one-of-its-kind features

- 1) The richest European Messinian palaeofauna within a cave (De Giuli et al. 1988)
- 2) Quartz crystals developing in cave at low temperature (Forti 1993)
- 3) Calcite bubbles inside a gypsum cave (Ercolani et al. 2013)
- 4) Lapis specularis "coins" (Lo Conte et al. 2020)
- 5) Manganese dendrites within gypsum crystals (Ercolani et al. 2022)

phenomena described for the first time in the literature in the given locality

- 1) First explanation of the genesis of the "mammelloni" (mamelons) structure in the Messinian gypsum (Vai & Ricci
- 2) First description of anthropogenic gypsum flowers in a gypsum cave (Forti et al. 2019)

CS 6 - EVAPORITI DI SAN LEO

one-of-its-kind features

1) The only cave totally developed in alabastrine gypsum after selenite

CS 7 - GESSI DI ONFERNO

one-of-its-kind features

1) The largest syn-sedimentary "mammellone" (mamelon) of the world inside a cave

ADDITIONAL DATA 2:

ELEMENTS FOR A POTENTIAL OUTSTANDING VALUE

IN OTHER LOCALITIES AROUND THE WORLD

In analogy with Additional Data 1, the following lists are the result of the analysis of the provided bibliography (see Annex 7.a of the Nomination Document) and in Calaforra & Forti 2021 Speleothems of Gypsum and Anhydrites Memoria 36 IIS..

SANTA NINFA (SICILY) - ITALY

one-of-its-kind features

1) The only gypsum helictites in the world (Calaforra & Forti 2021)

phenomena described for the first time in the literature in the given locality

1) First description of gypsum tabular crystals (Calaforra & Forti 2021)

VERZINO (CALABRIA) - ITALY

one-of-its-kind features

- 1) The only "floating half bubbles" speleothem in the world (Forti & Chiesi 1995)
- 2) The only calcite organogenic flowstonein the world (Poluzzi & Minguzzi 1998)

phenomena described for the first time in the literature in the given locality

1) First description of celestite crystals in a gypsum cave (Carrozzini et al. 1996)

PODOLIA - UKRAINE

one-of-its-kind features

1) The largest hypogean gypsum cave of the world (Andreychouck et al. 2009)

phenomena described for the first time in the literature in the given locality

1) Biogenic pseudo-stalactites and pseudo-stalagmites consisting of Fe-Mn oxides and hydroxides (Andreychouk & Klimchuk 2010)

HARTZ - GERMANY

one-of-its-kind features

- 1) The only gypsum leathers speleothem in the world (Kupetz &
- 2) The only "Dolomite ash" (gypsum, calcite and dolomite powder) in the world (Kupetz & Knolle 2015))

SORBAS - SPAIN

one-of-its-kind features

The only gypsum balls in the world (Calaforra & Forti 1993) phenomena described for the first time in the literature in the given locality

- 1) First description of gypsum fir speleothem (a stalagmite covered by coralloids) (Calaforra & Forti 2021)
- 2) First description of hollow stalagmites (Calaforra & Forti 1993)

[continued on p.13]

The information in the tables 1 and 2 can thus be read, for example, as follows:

- there are 7 different karst forms in CS1 "Alta Valle Secchia" vs 16 in CS 4 "Gessi Bolognesi" (Tab.1, first
- every Component Site sits in one single climate zone (Tab.1, 11th row): CS1 shows "Warm-summer Mediterranean climate" whereas CS 2-7 are "Humid subtropical climate". For this reason, in the second table ECKNA shows 2 climate zones.
- The same applies for evaporite age: CS1 is "Triassic" and CS2-7 are "Miocene" and there is just one evaporite age in each Component Site (Tab.1, 12th row), but consequently EKCNA spans over 2 evaporite ages in the second table. On the other hand, the Sivas Basin containing Eocene, Oligocene and Miocene evaporites, yield a score of 3.

A comparison on absolute numbers alone is not easy, since some categories can range from 0 to 30, whereas others range only from 0 to 1, depending on the number of possible types described in the row.

For this reason, a second group of tables are presented. The aforementioned absolute numbers are express as a percentage of the number of all possible manifestations worldwide. This means for example that the number of different speleothem types in CS4 "Gessi Bolognesi" (= 27) has been divided by 46, which is the total number of different known types around the word. This led to a value of 59%. This percentage is thus an indicator of the representativeness of the category in CS4, against the entire spectrum of known speleothems.

Therefore, in this locality a visitor can observe 59% of the possible type of world speleothems. This percentage also allows to compare a single Component Site against another locality in the world.

The characteristics of each site are evaluated at global scale. For this reason, also the role played in the development of the speleological science has been taken into account. This is an important point because these features are well comprehensible by the visitors, as they represent type-sites and type-references for the description of karst features anywhere else on our planet.

The data collection took place according to the description in the international literature (see Annex 7.e – Biblographic references) and inspection of the sites by members of the scientific committee. Comparative judgments expressed in the text of the ND are a summary of the results of these analyses, integrated by a coherent

			THE REPRESENTATIVENESS RTS ATTRIBUTES THEMES (GROUP OF ATTRIBUTES)	c.s.1 - Alta Valle del Secchia	c.s.2 - Bassa Collina Reggiana	c.s.3 - Gessi di Zola Predosa	c.s.4 - Gessi Bolognesi	c.s.5abc - Vena del Gesso Romagnola	c.s.6 - Evaporiti di San Leo	c.s.7 - Gessi di Onferno
	on going		karst forms / geomorphology	32%	18%	9%	73%	68%	50%	Solution Solution
		epigean		44%		22%	11%			
on-going geological processes in the development of landforms, and significant geomorphic or physiographic features		hydrology (salt springs)	100%	0%	0%	0%	0%	0%	0%	
	THEMES (GROUP OF ATTRIBUTES) karst forms / geomorphology 32% 18% 9%	59%	65%	15%						
				32% 18% 9% 73% 68% 50 44% 11% 22% 11% 22% 33 100% 0% 0% 0% 0% 0 9% 4% 26% 59% 65% 15 22% 2% 4% 33% 9% 7 67% 22% 33% 67% 33% 22 100% 0% 0% 0% 0 0 0 50% 25% 50% 75% 75% 25 10% 0% 6% 52% 6% 0 15% 0% 3% 12% 15% 3 3% 3% 3% 3% 3% 3 6% 6% 6% 6% 6% 6 0% 0% 0% 100% 0% 0	7%					
	and si-	hypogean	THEMES (GROUP OF ATTRIBUTES) karst forms / geomorphology evolutionary typology hydrology (salt springs) speleothems minerals crystal habit diapirism hydrogeology hydrogeology one-of-its-kind features features described for the first time in the literature climate zones significant post-depositional phenomena of life syn-depositional palaeontology post-depositional palaeontology one-of-depositional palaeontology of life syn-depositional palaeontology post-depositional palaeontology of o	33%	67%	33%	22%	22%		
_		Repigean Period Period	diapirism	100%	0%	0%	0%	0%	0%	0%
			25%	25%						
	graphic		0%	0%						
R I O	features	reference		15%	0%	3%	12%	15%	3%	3%
		climate	climate zones	3%	3%	3%	3%	73% 68% 50% 11% 22% 33% 0% 0% 0% 59% 65% 15% 33% 9% 7% 67% 33% 22% 0% 0% 0% 75% 75% 25% 52% 6% 0% 12% 15% 3% 3% 3% 3% 6% 6% 6% 100% 0% 0% 0% 100% 0% 0% 0% 0%	3%	
	additional		evaporite age	6%	6%	6%	6%	6%	6%	6%
O			significant post-depositional phenomena	0%	0%	0%	100%	0%	9:50 50% 50% 50% 60% 60% 60% 60% 60% 60% 60% 6	0%
		record of life	syn-depositional palaeontology	0%	0%	0%	0%	100%	0%	0%
		record of file	post-depositional palaeontology	0%	0%	0%	100%	0%	0%	0%
		AVERAGE REPRES	SENTATIVENESS OF ATTRIBUTES	30%	6%	11%	39%	27%	11%	11%

percentages are calculated dividing the number of attributes by the number of possible karst phenomena representativeness is the arithmetic average of the percentages

• Table 3 Representativeness of component parts attributes into the nominated serial property

scoring system, inspired by international reviews (as listed above) and from suggestions provided by international scholars in the endorsement letters (see Annex 3.2.b).

Some of these scientists are: Prof. Paul Williams (New Zealand and author of the IUCN thematic frameworks for evaporitic karst), Prof. José María Calaforra of the University of Almeria (specialist of the karst area of Sorbas), Prof. Viacheslav Andreychouk (expert of the Pinega and Kungur area in Russia), Prof. Alexander B. Klimchouk (expert of the Podolia in Ukraine). Also some international organization offered indications on the comprehensiveness of the candidate property, including the International Union of Speleology with the endorsement of the Past Presidents Prof. Arrigo Cigna (Italy) and Prof. George Veni (USA), and of the current President Prof. Nadja Zupan Hanja, who is also UNESCO chair on karst education.



• Annex 3.2.b (Scientific endorsement). ND § 3.2.c p.117 -120

OF F AMO	on-going geological processes in the deve- lopment of landforms, and si- gnificant geomorphic or physiogra- phic features world reference springs number of different spe- leothemes number of minerals hypogean number of minerals diapirism hydrogeology one-of-its-kind features features des- cribed for the literature			EVAPORITIC KARST AND CAVES OF NORTHERN APENNINES	SANTA NINFA - SICILY - ITALY	VERZINO - CALABRIA - ITALY	PODOLIA - UKRAINE	HARZ - CENTRAL GERMANY	SORBAS - SPAIN	PINEGA - RUSSIA	KUNGUR - RUSSIA	DARHEDI (BIR AL GANHAM) - ALGERIA	NEW MEXICO - USA	NEUQUÉN - ARGENTINA	PUNTA ALEGRE - CUBA	KAVAJA - ALBANIA	SIVAS BASIN ANATOLIA - TURKEY
		epigean	geomorpho- logy	86%	45%	18%	9%	23%	68%	41%	9%	18%	32%	18%	27%	36%	27%
				78%	11%	22%	11%	22%	11%	11%	11%	11%	11%	11%	22%	11%	67%
	geological processes in the deve- lopment of landforms, and si- gnificant geomorphic or physiogra-		presence of salt	100%	0%	0%	0%	0%	0%	0%	0%	0%	0%	0%	0%	100%	100%
		hypogean	different spe-	74%	35%	11%	4%	4%	22%	2%	4%	2%	9%	2%	4%	0%	0%
				49%	9%	11%	27%	9%	0%	7%	36%	2%	2%	2%	2%	0%	0%
=			number of minerogenetic	89%	33%	44%	22%	22%	33%	22%	44%	22%	11%	11%	33%	11%	11%
>			diapirism	100%	0%	0%	0%	0%	0%	0%	0%	0%	0%	0%	100%	0%	100%
	phic features			100%	75%	50%	25%	25%	50%	25%	0%	25%	25%	25%	25%	0%	0%
_				74%	3%	3%	3%	0%	6%	0%	0%	0%	6%	0%	3%	0%	0%
ш			cribed for the first time in the	52%	3%	6%	3%	6%	3%	3%	15%	0%	3%	6%	0%	0%	0%
U		climate	climate zones	6%	3%	3%	6%	3%	3%	3%	3%	3%	3%	3%	3%	3%	3%
		major	evaporite age	11%	6%	6%	6%	11%	6%	6%	6%	6%	6%	6%	6%	6%	17%
	additional	stages of earth's history	significant post-depositio- nal phenomena	100%	0%	100%	0%	100%	0%	0%	0%	0%	0%	0%	0%	100%	100%
	values	record of	syn-depositio- nal palaeonto- logy	100%	0%	0%	0%	0%	0%	0%	0%	0%	0%	0%	0%	0%	0%
		life	post-depositio- nal palaeonto- logy	100%	0%	0%	0%	0%	0%	0%	0%	0%	0%	0%	0%	0%	0%
	AVERAGE REPRE	SENTATIVENE	SS OF ATTRIBUTES	75%	15%	18%	8%	15%	14%	8%	9%	6%	7%	6%	15%	18%	28%

percentages are calculated dividing the number of attributes by the number of possible karst phenomena representativeness is the arithmetic average of the percentages

^{• &}lt;u>Table 4</u> Representativeness of ECKNA

1.* COMPARISON WITH WORLDWIDE LOCATIONS, INCLUDING THE SIVAS BASIN (TURKEY)

The attributes collected in Annex 3.2 are the result of the analysis of the international literature (also included in Annex 7) and direct inspection of the sites; the attribute categories derive from international reviews (e.g. Klimchouk et al., 1996 as mentioned in chapter 3.2.C) or are declined to the requirements provided by IUCN. The selection of localities is based on the international literature, including the sources suggested in Williams 2008, especially for the specificity of climate.

With regard to the Sivas Basin of Central Anatolia (Turkey), from the geological point of view, its three main marine and continental Eocene, Oligocene and Miocene gypsum Formations represent outstanding examples of post-depositional phenomena including, gypsumanhydrite transitions, halite diapirism, halite dissolution, evaporite recycling and tectonic deformation (Pichat et al., 2019). The karst area is characterized by imposing surface features such as blind valleys, sinkholes, polje, uvala, and recent collapse dolines (literature list below). Small forms such as karren and, more rare "candles" have also been documented. However, a very limited number of caves has been summarily explored and described in the literature (see list below), and most of them are of very small size (between 10 and 20 meters in length), the largest cave reaching less than 500 meters in length.

Salt springs are also present with a mean annual discharge of maximum 1.10 m³ s⁻¹ (Kaçaroglu et al., 2001).

Another important difference is the lack of documented paleokarst in the Sivas gypsum and karst-related fossil remains.

In summary, referring to criterion (viii), the Sivas evaporite are surely significant and spectacular examples of on-going geological processes in the development of landforms, and geomorphic and physiographic features of surface karst, but not of hypogean karst and karst hydrology. Moreover they do not represent major stages of Earth's history (comparable to those of the Upper Triassic beak-up of the Pangea and the turning of the entire Mediterranean Sea into a giant salina at the end of the Miocene). Missing is also the record of life, from both, the evaporite rocks (crystals do not include fossils remains as in the Messinan of CS2-7) and the karst systems (as the case of CS3, CS4, CS5).

The Sivas evaporites were included in the new comparative analysis provided. New data have also been added to the tables for the Kavaje area (Albania), as new scientific fieldwork has meanwhile been conducted directly in the area by members of the nomination's scientific working group.

PINEGA - RUSSIA

one-of-its-kind features

1) The only gypsum porcupine aggregate of cryogenic gypsum in world (Calaforra & Forti 2021)

KUNGUR - RUSSIA

one-of-its-kind features

- 1) The only aragonite antigravitative soda straws in the world (Andrevchouk et al. 2013)
- 2) The only calcite subacqueous antigravitative soda straws in the world (Calaforra & Forti 2021)
- 3) The only cryogenic calcite and gypsum powder in the world (Andreychouk et al. 2017)
- 4) The only cryogenic powders (of different minerals) in the world (Andrevchouk et al. 2013)
- 5) The only howlite mineral occurrence in a cave (Andreychouk et al. 2017)

NEW MEXICO - USA

one-of-its-kind features

1) The only Christmas tree (a combination of stalactite and stalagmite) in the world (Calaforra & Forti 2021)

phenomena described for the first time in the literature in the given locality

- 1) First description of botroidal gypsum stalactites (Calaforra & Forti 2021)
- 2) First description of gypsum powder (Calaforra & Forti 1993)

NEUOUEN - ARGENTINA

one-of-its-kind features

- 1) The only cemented gypsum powder speleothem in the world (Forti et al. 1993)
- 2) The only gypsum chimney in the world (Forti et al. 1993)

PUNTA ALEGRE - CUBA

phenomena described for the first time in the literature in the given locality

1) First description of bassanite powder (Chiesi & Forti 1992

ADDITIONAL REFERENCES

MADONIA G. & FORTI P. (EDS.) 2003 Le aree carsiche gessose d'Italia Memorie della Società Speleologica Italiana s. II, v. XIV, 286 pp. http://www.venadelgesso.it/le-aree-carsiche-gessose-d-italia.html

FORTI P. (ED.) 2004 Gypsum Karst Areas in the World: their protection and tourist development Memorie della Società Speleologica Italiana s. II, v. XVI, 168 pp. http://www.venadelgesso.it/2019/1/ gypsumkarstareas.pdf

ALAGOZ C.A. 1967 – Sivas cevresi ve dogusunda jips karsrti olaylari (gypsum karst around and east of Sivas) Ankara, University Faculty of Geography thesis, 175 pp

DOGAN U., SERDAR Y 2004 Gypsum karst south of Imrahnli, Sivas, Turkey BCRA 21(1), 7-14

DOGAN U., OZEL S. 2005 Gypsum karst and its evolution east of Hsafik (Sivas, Turkey) Geomorphology 71, 307-388 DRAHOR M. G. 2019, Identification of gypsum karstification using an electrical resistivity tomography technique: the case study of Sivas gypsum karst area (Turkey) Engineering Geology 252, 78-98

KAÇAROGLU F., DEGIRMENCI M., CERIT O. 2001, Water quality problems of a gypsiferous watershed: Upper Kizilirmak basin, Sivas, Turkey, Water, Air, and Soil Pollution, 128, p. 161–180.

KESKIN I., YILMAZ I. 2016 Morphometric and geological features of karstic depressions in gypsum (Sivas, Turkey) Environmental Earth Sciences 75, p. 1–14.

GÖKKAYA E., GUTIERREZ F., FERK M., GORUM T. 2021, Sinkhole development in the Sivas gypsum karst, Turkey Geomorphology, 386, 20 p.

GÖKKAYA E., GUTIERREZ F. 2022 Poljes in the Sivas gypsum karst, Turkey Geomorphology, 417, 19 p.

MAYER D.V. 1974, Gypsum caves in Turkey BCTA Bulletin 4, p.15-16

OZEL S., DARICI D. 2020, Environmental hazard analysis of a gypsum karst depression area with geophysical methods: a case study in Sivas (Turkey) Environmental Earth Sciences 79, 115, 14 pp.

PICHAT A., HOAREAU G., CALLOT J.P., RINGENBACH J.C. 2019, Characterization of Oligo-Miocene evaporite-rich minibasins in the Sivas Basin, Turkey, Marine and Petroleum Geology 110, p. 587–605.

WALTHAM T. 2002 Gypsum Karst near Sivas, Turkey BCRA 29(1), p. 39-44

1.** Comparison among component parts of the nominated serial property

Component Site 2 was included in the candidate area because of the important role it has played in the history of karst hydrogeology, being one of the first sites studied for this purpose, already in the 16th century (cf. ND, p.109).

Another key aspect is the contribution of this CS for the integrity of the karst phenomenon, and its complementary to the other Component Sites, in particular CS 5a,b,c "Vena del Gesso Romagnola", as karst systems are generally arranged parallel to the gypsum outcrop.

This anomalous karst system direction is due to peculiar geological conditions, which control the base-level in oucrops that are completely surrounded by clay. This creates a hydrological condition where karst systems are not following the general slope at the Apennine margin but run parallel to it. As a result, the conduits are no crossing the strata along dip, as in CS 5a,b,c but developed along strata strike. The inclusion of CS2 thus adds to the completeness of the readability of the variety of karst phenomena in the serial nomination.

Component Site 6 "Evaporiti di San Leo" has characteristics not found in other parts of the nominated property. As far as is known the cave represent the only example in the world where karstic conduits cross alabastrine gypsum formed at the expenses of the selenite crystals. The shape of the crystals (pseudomorphs), which are up to 30 cm across, are beautifully exposed in the walls. the protected environment of the cave and the karst dissolution produced a unique exposure to observe the crystals in great details, which cannot be appreciated at surface outcrops.

In summary, CS6 provides the only example in the world where a collection of complex post-depositional phenomena (including the gypsum-anhydrite-gypsum transitions and the formation of native sulphur at the expenses of gypsum) are easily accessible and easy to understand within an evaporite cave.

Component Site 7 "Gessi di Onferno" From the geological point of view the karst landscape represent an outstanding example of a blind valley formed in clays by a single allochtonous gypsum block.

The touristic track into the cave provides one the best example of comprehensiveness of the

karst system by a stream crossing the entire gypsum outcrop, from one margin to the other, from sinkhole to resurgence. It also includes the largest mamellon of the world, a syn-depositional feature (giant load cast consisting of large gypsum crystals grouped together to form cavoli-structure), that is dramatically exposed by the dissolution phenomena leading to the formation of the conduits and large collapse rooms.

In summary, in a relatively small area of less than 1 km², a complete karst system, very easy to understand, can be walked by visitors starting from the relatively small blind valley. The underground touristic system, on the other hand, provides an excellent collection of easy to ready karst features (including multiple-level conduits, clastic infill, antigravitative galleries) taking the visitor through the entire crossing of the gypsum block. A sort of outstanding miniature, complete karst system containing world-grade karst features.

- 2. Correspondence to the accepted scientific framework for classifying evaporitic Karst
- 2. External desk reviewers have expressed different views regarding the significance of the nominated property in relation to accepted scientific frameworks for classifying evaporitic karst. Could the State Party please provide an expanded scientific response, including references, regarding the correspondence of the nominated property to the frameworks provided in the relevant IUCN Thematic Studies (Williams, P. (2008). World Heritage Caves and Karst and Mc Keever, P.J. and Narbonne, G.M. (2021). Geological World Heritage: a revised global framework for the application of criterion (viii) of the World Heritage Convention), building on the information provided in the nomination document (p.110). This should set out to what extent the nominated property, as a stand-alone site, could be considered as the most significant option for addressing the remaining gap that was identified in the representation of caves and karst on the World Heritage List;



The nominated property responds to the requirement of Williams 2008 framework, confirmed by Mc Keever and Narbonne 2021.

In the Nomination Document, pag. 106, it is stated that "This approach aims to follow the indications reported in the IUCN document "World Heritage Caves & Karst" published in 2008, where it was noted that: in order to evaluate the coverage of karst on the world heritage List, each site needs to be reviewed in the context of three components:

- its climatic environment and karst style i.
- the comprehensiveness of its karst system
- its geology and landscape history." iii.

The comprehensiveness of karst system is proven by the numeric comparative analysis provided: 28 geomorphological features, 46 speleothemes, 45 evaporite caves minerals, 9 minerogenic mechanisms among other characteristics. An inventory of 741 caves has been published to geolocate the distribution of the aforementioned attributes, and it guided the selection of the CS and the definition of the nominated property boundaries.

Geologic and landscape history: the evaporitic deposits have been laid from seawater during two major geological events: the opening of the Tethys sea during the breaking up of the Pangea supercontinent in the Late Triassic, and during the Late Miocene "salinity crisis" which turned the Mediterranean Sea into a giant salina. The geologic evolution of this area led to the development of complex post-depositional modification of gypsum and halite during the evolution of the Northern Apennine mountain chain. Additional information about geological and landscape values are present in chapters 2 and 3 of the Nomination Dossier.

With regard to the "its climatic environment and karst style" it should be noted that, for instance, in White, Culver, Pipan, 2019 "Encyclopedia of Caves" pag. 487 it is stated that this nominated property is "the best documented example of caves formed in open karst" as proved also by comparative analysis in Annex 3.2, pag. 10.

Williams 2008 pointed out that evaporites are highly soluble and so significant landscapes occur in drier parts of the world, although in wet zones evaporite outcrops are reduced to almost no relief. Gypsum underlies karst landscapes in parts of the world that are relatively dry but not necessarily arid.

One of the most qualifying characteristics of the nominated property is that the subtropicalhumid and warm-summer Mediterranean climates provides a delicate equilibrium allowing an optimum context for large and complex karst system to develop, without an extensive flattening of the gypsum outcrops.

The nominated property presents karst features that are expressed at their maximum extent because the climate conditions are the best "compromise" between wet and arid climate zones for evaporites.

For these reasons, together with the fact that there a visitor may easily access the largest variety of geological and karst features, the nominated property may be considered as the most significant example for addressing the gap of representation of caves and karst identified in the World Heritage List.

3. More details on the attributes listed for criterion (VIII)



3. In line with the above, the Panel recommends providing more details on the attributes listed for criterion (viii) on p.108-109 and p.112-113 of the nomination document. Desk reviewers noted for instance the diversity of chemical deposits and minerals associated with the gypsum caves of the nominated property as important attributes, but that precise figures and sources underpinning this claim are not provided in the comparison of the nominated property with the world's gypsum caves and the related star-rating.



 Annex 3.2.A (Comparative analysis).
 ND § 3.2.A p.106 The precise figures and sources have been provided in the Annex 3.2 of the ND. The annex indicates the presence of each mineral/chemical deposit/speleothem in every component site and in selected international localities. The sources for the data are also included in the Annexes, A.3.2 Comparative analisys. Some additional information are now available in a recent publication about speleothems and cave minerals in gypsum caves of the World:

CALAFORRA & FORTI 2021 Speleothems of Gypsum and Anhydrites Memoria, 36 IIS, 136 pag. (http://www.venadelgesso.it/2021/speleotemi.pdf)

B. **INTEGRITY**

4. Regarding the integrity of the nominated property, the Panel would be grateful if the State Party could:



- a) describe, in brief, the caves and the evaporate outcrops that are not located within the nominated property, but located either within or outside the buffer zones, and explain the importance of these geo-sites (see Annex 1 – Detailed Geological Map of the nomination dossier);
- b) indicate the potential (and the State Party's willingness to consider), in future, merging currently separate nominated component parts and expanding the buffer zones of the nominated property to improve connectivity and to cover all proposed attributes;

4.A Brief description of caves and evaporate outcrops surrounding the nominated property

The caves and the evaporitic outcrops not located within the nominated property are outside of any protected area and are considered of scarce geological and speleological relevance. The main reasons are:

- 1. limited length,
- 2. lack of minerals, speleothems,
- 3. partial or total destruction after natural collapse (extinct cave).

Only 9 caves that are actually outside of the nominated property show at least one significant geological or speleological feature: three of them are in a Buffer zone, but far from the rest of the nominated property, six are outside of any protected area.

There are three areas where the evaporite outcrops are not part of the nominated property:

- 1. scattered outcrops with no caves in the Triassic Gypsum (near CS1 Alta Valle Secchia);
- 2. scattered outcrops near Sassofeltrio (near CS7) with no caves and no specific geo-conservation measures at the moment;
- 3. scattered outcrops near Novafeltria (near CS6), with caves of limited size and no specific geo-conservation measures at the moment; the caves in this area have a scarce presence of carbonate and gypsum spelothems, with no particular geological and speleological interest.

The main source for this data is the "regional cadastre of caves, artificial cavities and karst areas" (cf. Nomination Document, pages 104, 125, 157). The second reference to the definition of the nominated property boundaries is the geological map at scale 1:10.000, used to locate evaporite outcrops.

4.B Potential merging of separate component parts and expansion of buffer zones

The relationships between the different component parts of the nominated serial property have been carefully evaluated and selected in order to create a complete and representative series of the manifestations of the phenomenon of karst in evaporites in a humid subtropical environment, which is very particular to these latitudes. This choice has led to the inclusion in the series of all the significant areas of the phenomenon, even though these may be at a considerable distance from each other. The definition of the proposed perimeters for the core and buffer areas of the nominated property has been equally long considered, taking into account the geological attributes and the geographical and physical characteristics of the territory.



 Nomination document (Stat of conservation) § 4.A p.125 ff.

Given these premises, even though there is no preclusion by the State Party to discuss it in the future, the hypothesis of physically linking the different component parts by enlarging the buffer zones seems hardly feasible. Considering the geographical scale at which the geological phenomenon manifests itself, the main links between the component parts are of a genetic type. However, there are also physical links that manifest themselves both on the surface and in the subsurface. At the current state of knowledge, the nominated area provides most of these links. However, considering that speloeological exploration and research is constantly evolving (as it is set forth and supported by the Region of Emilia-Romagna through a specific regional law, RL 9/2006), it is not excluded that in the future the possibility of new expansions and/or connections among the component parts will be created.

Moreover, from an organisational point of view, good management links already exist, that the inclusion in the World Heritage List could further strengthen and refine. The management approach of connectivity conservation is already practised through well-established collaborative relationships between protected areas, as the nearby example of Appennino Tosco-Emiliano Biosphere Reserve also demonstrates.

The only component parts that are close enough to lend themselves to a possible fusion are 5a (Monte Penzola), 5b (Monte del Casino) and 5c (Monte Mauro), all of which are included in the Vena del Gesso regional park. This possibility has been carefully studied but there are manmade obstacles, currently insurmountable (settlements, infrastructures, various human activities), that prevent the perimeter of a single core zone. However, a single buffer zone that guarantees the ecological continuity of the area, has been established.

C. PROTECTION AND MANAGEMENT

5. Regarding the protection of the nominated property, the Panel would be grateful if the State Party could please provide



- a) a succinct clarification to what extent the protection of the geo-sites is integrated in the protected area law(s) and to what extent the protective designations specifically serve the protection of geological values;
- b) a map, and GIS shapefiles for each nominated component part if available, showing an overlay of key attributes (see Annex 1 – Detailed Geological Map of the nomination dossier) and all protective designations that serve the protection of the geological values of the nominated property;
- c) a map clarifying prohibited activities (see p. 159-161 of the nomination document) in relation to the nominated component parts and buffer zones;

5.A The protection of the geo-sites and geological values in the protected area laws

Geo-sites protection is integrated in the protected area regulations and in the Natura **2000 Network sites** as they are recognised and regulated through the same protection laws. In particular, the protection of the geosites of c.s. 1 is regulated by the protection laws of the Appennino Tosco-Emiliano National Park.

The protection of the geosites of component sites 2 to 7 is regulated by Regional Law no. 9/2006 "Rules for the conservation and enhancement of Emilia-Romagna's geodiversity and related activities". This law is specifically aimed at the protection, knowledge and valorisation of geosites (epigeous and hypogean), caves and karst areas in Emilia-Romagna.



Nomination

document

(Protection)

§ 5.B p.139-155

More specifically, this law establishes that geo-sites, natural caves and karst areas located in the various protected areas of the region (regional parks, nature reserves, N2000 Network sites, protected landscapes, 'areas protected by national law') are subject to the specific regulations of the protected areas in which they are located.

In particular, the regional law stipulates that geo-sites located in regional park areas under strict protection are protected directly by each park. In the areas of the parks subject to general protection, access, research, and exploration of cavities for scientific purposes, are allowed on the basis of programmes drawn up by the speleological groups affiliated with FSRER (Regional Speleological Federation of Emilia-Romagna), and other specifically authorised speleological groups.

 Overall Management Strategy p.36-47

Geo-sites located in the N2000 network areas are protected by the protective regulations of each area and are subject to environmental impact assessment.

c.s. #	Reference laws for the protection of geosites	Comments
1	Regulations of the Appennino Tosco-Emiliano National Park Territorial Plan	the regulations include specific measures to conserve the geological heritage and the water circulation cycle. (DPR 21/05/2001, L. 394/1991)

• Table 5 The regulatory system for the protection of geosites and geo-conservation

c.s. #	Reference laws for the protection of geosites	Comments
	• Regional Law No. 9 of 10/07/2006 on the conservation of geodiversity.	
	• Regional Law No. 6 of 17/02/2005 on the entire system of protected areas and Natura 2000 sites. artt.28 e 45	
	• General and specific conservation measures for Natura 2000 sites (DGR n. 1147/2018);	
	• Founding Laws regional parks: Gessi Bolognesi (LR n.11 of 2/04/1988), Vena del Gesso (LR n.10 of 21/02/2005);	Protective designations for protected areas differ according to the type of protected area (national park, regional parks, N2000
2-7	• Territorial park plan (Gessi Bolognesi DGR n.2283 of 02/12/1997);	network sites, nature reserves, etc.) but all include conservation of the geological and ge-
	 Regional parks regulations: Gessi Bolognesi e Calanchi dell'Abbadessa (DGR no. 2256 of 12/27/2021), Vena del Gesso romagnola (DGR no. 2000 of 12/28/2020) and Regulations for the protection of the geological and archaeological heritage of the Vena del Gesso Romagnola (DGR no. 1202 of 09/21/2020); 	omorphological heritage among the specific conservation objectives.
	• Onferno Nature Reserve founding law (Regional Council Resolution No. 421 of 04/23/1991);	
	• Onferno Nature Reserve Regulations (Rimini Provincial Council Resolution no. 3 of 28/01/2010).	

In addition, law 9/2006 established the 'Inventory of geo-sites in Emilia-Romagna' and the 'Cadastre of natural caves in Emilia-Romagna', which are essential knowledge tools to protect geosites. The inventory and the cadastre are an integral part of the urban planning instruments.

• Table 6 Knowledge tools of the Regional Law 9/2006 for the protection of geodiversity

Tool	Description	web link
Geo-sites inven- tory	A report was created for each geo-site, containing a geological map with the perimeter of the geo-site, a geographical description, a geological description highlighting geological interest, values, protection tools, and the degree of accessibility.	https://applicazioni.regione.emilia-ro-magna.it/cartografia_sgss/user/viewer.jsp?service=geositi
Cadastre of natu- ral caves	A sheet was created for each cave with a brief description, identification data, geological and speleological survey, underground water circulation diagram, and a photo gallery.	https://geo.regione.emilia-romagna.it/ cartografia_sgss/user/viewer.jsp?ser- vice=grotte

All the protective designations contain precise references to the geoconservation. Although the protective designations for protected areas differ according to the type of protected area (national park, regional parks, N2000 network sites, nature reserves, etc.) but all include conservation of the geological and geomorphological heritage among the specific conservation objectives (see Tab. 7).

c.s. #	protective designations	protection purposes of geological values included (abstract)
1	 Founding Act of Appennino Tosco-Emiliano National Park (Decree of the President of the Italian Republic 21 May 2001) – Annex A "Protection regulations". L. 394/1991 art.11 	Art. 2 "Protection and promotion": The protected area ensures the conservation of geological formations, paleontological singularities, hydraulic and hydrogeological balances. Art. 3 "Prohibitions": In the protected area it is forbidden: - the removal of materials of relevant geological and paleontological interest, with the exception of that carried out for research and study purposes, subject to authorisation by the Park; - the opening and operation of quarries, mines and dumps, as well as the removal of minerali(art.3) - to light fires;
2	• Specific Protection measures of the SCI-SAC_ IT4030017 - Ca' del Vento, Ca' del Lupo, Gessi di Borzano (DGR n. 1147/2018)	·
3	• Specific Protection measures of the SCI-SAC_ IT4050027 - Gessi di Monte Rocca, Monte Capra e Tizzano (DGR n. 1147/2018)	
4	 Founding Low of Gessi Bolognesi-Calanchi Abbadessa Regional Park (1988) Territorial park plan (DGR n. 2283 del 02/12/1997) Regional parks regulations Gessi Bolognesi e Calanchi Abbadessa Regional Park (2021) LR n. 6/2005 art.28 	"Prohibitions": Any activity of collecting and removing fossils, minerals and concretions, as well as paleontological and archaeological findings in underground environments, opening of quarries, mines and landfills, free access to caves, lighting fires, modification or alteration of hypogeal habitats, and alteration of the underwater hydraulic system is forbidden. It is forbidden to open new quarries or expand existing ones
5a, 5b, 5c	 Fouding Act of Vena del Gesso Romagnola Park (2005) Regional parks regulations Vena del Gesso Romagnola Park (DGR n. 2000 del 28/12/2020) Regulations for the protection of the geological and archaeological heritage of the Vena del Gesso Romagnola (DGR n. 1202 del 21/09/2020); LR n. 6/2005 art.28 	Art. 1 "Purposes". The conservation, upgrading and valorisation of geological and geomorphological formations and outcrops of scientific, educational and landscape interest, with particular reference to elements protected by EU directives. Art. 6 "Prohibitions". Modification of the underground hydraulic system, alteration or modification of caves, sinkholes, resurgences or other surface or underground karst phenomena, unregulated access to caves and natural cavities, the opening of new quarries or landfills is prohibited
6	Specific Protection measures of the SCI-SAC_ IT4090003_Gessi Valmarecchia (2018)	It is forbidden to open new quarries or expand existing ones

Knowledge tools of the Regional Law for the protection of geodiversity

• <u>Table 7</u>

c.s. #	protective designations	protection purposes of geological values included (abstract)
7	 Onferno Nature Reserve founding law (Regional Council Resolution No. 421 of 04/23/1991); Onferno Nature Reserve Regulations (Rimini Provincial Council Resolution no. 3 of 28/01/2010). LR n. 6/2005 art.45 	Art. 2 "Purposes". Ensuring the protection and conservation of natural environments with special reference to the Onferno karst complex Art. 3 "Protection rules". The collection and removal of minerals, rocks and limestone concretions is prohibited It is forbidden to open new quarries and mines

5 R Maps (and related GIS shpfiles) with the key geo-attributes e all the protective DESIGNATIONS

A digital map of each nominated component part is provided (as interactive PDF multilayer), together with the 12 shapefiles used to generate them. There is a single map for each component part, except for the c.s. 5a, 5b, 5c that are contiguous and have been plot in the same map, since they all share a single buffer zone, so there are 7 PDF maps in total.

All the files can be downloaded from https://regioneer.it/EKCNA-additional-information

During the meeting with the IUCN assessment coordination (conference call of 20 February 2023), it was agreed to provide multilayer PDF maps since they allow the reader to turn on/off each layer. This to facilitate the reading and the comprehension of the many protective layers overlapping in the nominated property.

NOTE 1:

To guery the multilayer map, it is necessary to open the PDF files with Acrobat Reader DC since it is the only software capable to show the layers individually, and to switch them off when necessary. If the PDF is opened in a web browser or using a preview application, the layers may be hidden or merged together..

Each map contains the following key geological attributes:

- Dolines
- Salt springs
- Caves (ranked by their scientific and speleological importance)
- Caves extension
- Surface idrography
- Hypogean water flow
- Geological units

Additionally, every map includes the boundaries of protective designations of the geological values of the nominated property, including:

- Geosites
- Natura2000
- National and Regional parks
- Legislative decree n.42/2004, Art. 136
- Protected Landscape

The basemap is a topographic map of the area at the scale 1:25 000 with an hillshade to emphasize the topography. Geological units are represented with a higher detail than in the Nomination Document and the geologic map includes also information about the Quaternary deposits. The legend provides a description of the lithology for all tectonic/ stratigraphic units.

5.0 Maps (and related GIS shpfiles) with the prohibited activities

Seven multilayer PDF maps of prohibited activities are provided for each Component Site (CS5a, CS5b, CS5c are shown in the same map since they share a common buffer area). All GIS shapefiles relating to the themes selected to generate the maps are provided in EPSG:25832 (ETRS89-UTM32) coordinates.

Each map contains the following layers:

- The boundaries of the nominated property and its buffer zone;
- Gypsum outcrops (a generalisation of the geological map, where only gypsum units are shown);
- The "total protection area" boundary, that marks areas where human access is strictly restricted;
- A topographic map, with hillshade, at scale 1:25 000.
- Area where it is forbidden:
 - the damaging, disturbance and killing of local fauna;
 - the collection and damage of local flora;
 - the unmanaged introduction of allochtonous species;
 - the extraction of significant geological and palaeontological materials;
 - the morphological alterations of karst and non-karst features;
 - the modification of water regime;
 - free access to the caves;
 - affixing of advertising signs;
 - to illuminate caves;
 - the excavation and quarrying;
 - the introduction of explosives;
 - camping;
 - to light fires;
 - overflight;
 - off-road transit;
 - the development of new buildings and roads;
 - the realization of technological works;
 - land-use changes in forest areas;

All the files can be downloaded from https://regioneer.it/EKCNA-additional-information

The 20 shapefiles used to generate the maps of the prohibitions listed on pages 159-161 of the Nomination Document include the overlay of all the polygons of the individual regulations/Zones of parks and reserves. In this way, whoever gueries a point will find the set of regulations in force at that point, including an extract of the relevant regulatory act for each individual topic.

NOTE 2:

In the PDF file, prohibited activities layers are turned off by default. To show them and to open multilayer **PDF maps** it is necessary to use Acrobat Reader DC since it is the only software capable to show the layers individually, and to switch them off when necessary.

> All the maps previews are included in this document on pages p. 46-75

6.A THE TIMEFRAME FOR THE MANAGEMENT STRUCTURE IMPLEMENTATION

The timetable for the establishment of the proposed management structure needs a total of 18 months. This procedure shall be divided into two sub-processes.

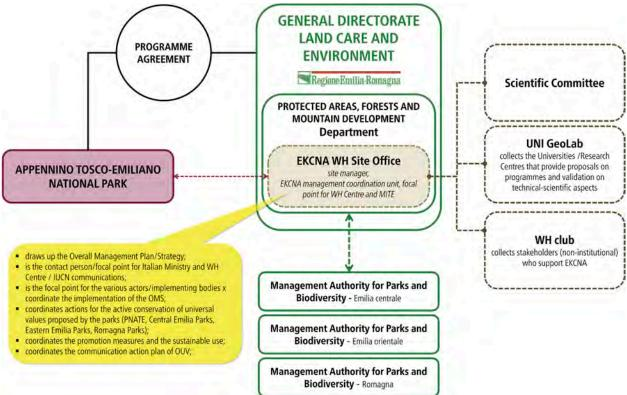
The <u>first process</u> concerning **the Programme Agreement** between the Emilia-Romagna Region and the Appennino Tosco-Emiliano National Park (a necessary inter-institutional pact) is going to be developed within 12 months after the potential inclusion in the WH List.

The <u>second process</u>, which concerns **the set-up of the EKCNA Office**, is going to be held within 6 months after the approval of the Agreement. This process has to follow these steps:

- Establishment of the ECKNA WH Site office at the Emilia-Romagna Region (Regional Act) to be followed, within 6 months, by the approval of the first management programme of the **EKCNA WH Site**
- Renewal of the "Memorandum of Understanding" and creation of an Institutional Committee (inter-institutional agreement among Region - Municipalities - Provinces - Park Authorities)
- Establishment of a Scientific Technical Committee (Regional Act)
- Establishment of an ECKNA WH Site supporter panel (Regional Act)

showing the proposed EKCNA management structure

• flow chart



6.B THE MONTE TONDO OUARRY ISSUE

It is confirmed that the regulations applied to the quarry area (Regional Law 10/2005 establishing the Vena del Gesso Park, and the conservation measures of the Natura 2000 Network, SAC-SPA areas) do not allow any expansion of quarrying outside the currently authorised perimeter.

The Regional Council has already expressed its views through various public statements, registered by the Legislative Assembly (Question N° 6048/2022 by the Deputy President of the

Region), confirming that the currently authorised perimeter consists an insurmountable limit to quarrying activities. These can continue only for the volumes that have not yet been excavated but have already been authorised by the current planning.

The current planning, the PIAE (Infraregional Plan for Mining Activities), has established the insurmountable limit of excavation within the perimeter of the current quarry, which is entirely inscribed in the buffer zone of the nominated property

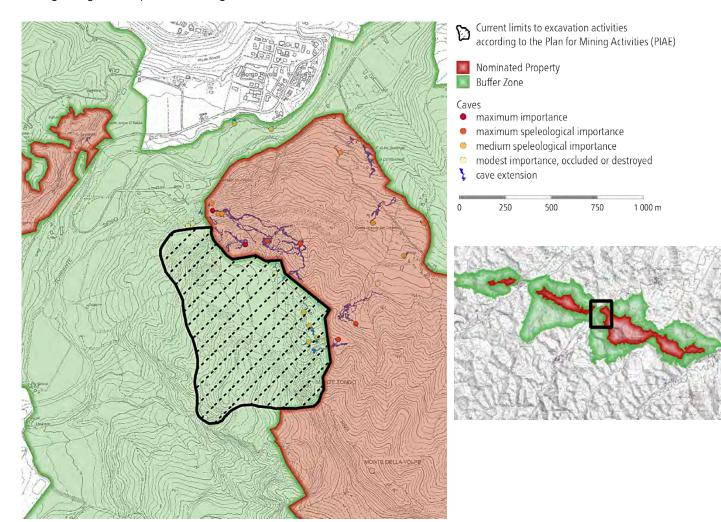
A new PIAE is being prepared, to be approved by 2024, in which the current mining limits and volumes are going to be confirmed. It is foreseeable that at the excavation rates of the recent years, the authorised mining activity will be exhausted within 10 years.

The Mining Concession also includes the project for the environmental restoration once the quarry's mining activity has ended, and the new PIAE will also approve the general guidelines for the overall landscape restoration.

The project will also deal with geological-environmental and historical-archaeological enhancement and will be publicly registered in the relevant administrations.

With the potential inscription on the WH List, the valorisation of the speleological and geological aspects ("gypsum banks", mineralogical attributes and elements of astrochronological value, etc.) will be extended and enhanced, and it will be developed in detail during the authorisation phase of the project itself.

The approval of the new PIAE by the Province of Ravenna hinges on the evaluation of the Emilia-Romagna Region, that provides binding conditions.



6.c The relationship between the nominated property and the UNESCO Biosphere Reserve

The primary objective of the Appennino Tosco-Emiliano Biosphere Reserve (ATEBR) is the conservation of an existing, sustainable relationship between man activities and the environment at the border between European and Mediterranean climates. The nominated C.S. 1 belong to ATEBR buffer zone and C.S. 2 is included in the transition zone of the reserve.

Management linkages: The coherence and complementarity of the management objectives and actions of the ATEBR and the nominated property will be entrusted to the same management authority: the Appennino Tosco Emiliano National Park. In fact, the National Park coordinates the management of the Biosphere Reserve and will also coordinate the management of CS 1 and 2 of the nominated property (CS 3 is not part of the ATEBR area).

Governance: At local scale, both the representatives of the municipalities within C.S. 1 and 2 and the Emilia Central Emilia Management Authority (*Ente di gestione per i Parchi e la Biodiversità – Emilia Centrale*), which manages the Natura 2000 Network Site of CS 2, participate in the governance of the ATEBR as members of the Territorial Management Committee.

Biosphere Reserve and Geo-conservation: The Biosphere Reserve nomination document stated how the territory of the ATEBR is endowed with a particular biodiversity and landscape diversity that is strongly conditioned - in structure and functionality - by its high degree of geodiversity (i.e. the area includes just under 200 geosites, both epigeous and hypogean). The aspect of geoconservation in the ATEBR is dealt mainly from the pedagogical point of view, through continuous actions of dissemination and transmission of geological values, such as the publication of geological guides, the organisation of geotourism itineraries, training courses aimed at the knowledge of the geological heritage for local operators, and educational activities for schools aimed at an initial field approach to the Earth Sciences.

6.D THE EXPERTISE OF THE PROTECTED AREAS STAFF AND CARABINIERI FORESTALI FOR GEO-CONSERVATION

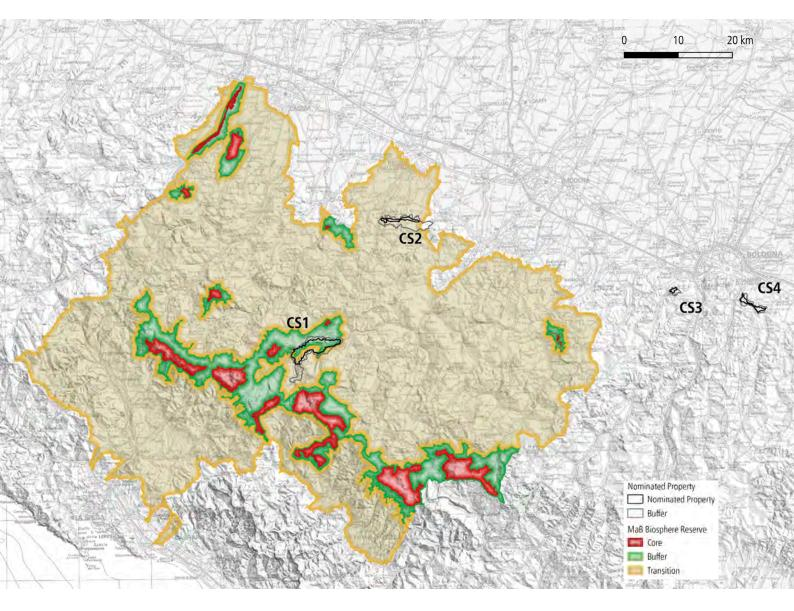
The Carabinieri Forestali are an environmental police department with high specialisation in environmental, land and water protection, as well as in the field of safety and control. They also have the task of sanctioning those who do not observe environmental protection measures. The Carabinieri Forestali are entrusted with the surveillance and guardianship of protected natural areas of national importance.

Therefore, as far as nominated property is concerned, the **Carabinieri Forestali are operational in the areas of CS.1**, included in the Appennino Tosco-Emiliano National Park. The national park area is in fact equipped with a specific department (Department of Carabinieri Forestali of the Appennino Tosco-Emiliano National Park). The staff assigned to CS.1 amounts to 11 people, including a responsible official with a degree in natural sciences and 10 forestry agents with skills acquired after a period of advanced technical-scientific training on environmental issues.

As far as geoconservation is concerned, in addition to ensuring observance of the park regulations, the Carabinieri Forestali ensure observance of the prohibition to take material of relevant geological and paleontological interest (including minerals) and to change the water regime. They also assist the Park in the conservation of geological singularities and palaeontological formations, biological communities and hydraulic and hydrogeological balances. The staff employed in the different component parts of the nominated property and their expertise are specified in the following tables.

6.E THE THE CURRENT AND PLANNED FUNDING AND STAFFING, ORIENTED TO GEO-CONSERVATION

The **table of staffing** shows the human resources and expertise available to each component part, distinguishing between full-time employed staff, part-time employed staff and rangers. Overall, the staff dedicated to the management of the protected areas of the nominated property consists of 64 people, 47 of whom full-time and 17 part-time. The staff is made up of graduates in the natural and earth sciences and includes foresters, geologists, naturalists, biologists, entomologists and



speleologists, as well as technical specialists in wildlife, agricultural and educational sciences. With specific regard to geoconservation, the nominated area can count on the expertise of five geologists and one entomologist and speleologist. Surveillance of the nominated property is carried out by 88 specially trained rangers, including 11 Carabinieri Forestali (CS.1), and 79 Volunteer Ecological Guards (CS.2-7, see ND, p.178).

The **table of current and planned funding** shows the financial resources allocated annually to the protected areas of the nominated property, for 2022 and for the three-year period 2023-25. For funding - current and planned - the types of source (European, national, regional, and local) as well as the current and capital expenditure are specified. In 2022, the nominated property benefited from 1,080,000 Euros in total.

For the three-year period 2023-25, taking into account the potential inscription on the World Heritage List, the Emilia-Romagna Region established a considerable financial increase. In fact, for the nominated property was planned an annual badget of € 2,270,000.

This budget allocated by the E-R Region includes the resources needed for the co-ordination of activities specifically oriented towards World Heritage. Among these, there is also a special contribution (€ 50,000) for the establishment and start-up of the activities of the ECKNA WH Site Office.

 The nominated component parts CS. 1 and CS.2 overlapped on the Biosphere Reserve of the Appennino Tosco-Emiliano

	Staffing							
n	c.s.	institutions	Sources of expertise a	and training in conservation a	nd r	management techniques		
		regional or municipal or park authority	department / division / office	full-time staff		part-time staff		rangers
1	Alta Valle Secchia	Appennino Tosco- Emiliano National Park	Office	2 forest graduate 1 geologist 1 naturalist graduate 1 entomologist and speleologist graduate 2 biologist	7			
			Technical Office	1 agrotechnician 1 wildlife technician 1 technician in animal production science	3			11
		Sustainability education - tourism and promotion	2 experts in tourism and land promotion 1 expert in sustainability education	3				
			Adiministrative Office	3 administrative graduates	3	2 administrative assistants	2	
		Mountain Union of Municipalities of Appennino Reggiano				1 forest graduate 1 geologist	2	
2	Bassa Collina	Management Authority for Parks	PNSP Collina Reggiana	2 graduates in technical- scientific disciplines	2	2 rangers	2	
	Reggiana	and Biodiversity - Emilia Centrale	33	1 technical-scientific degree	1	volunteer ecological guards		10
3	Gessi di Zola Predosa	Emilia-Romagna Regional Administration	Servizio Aree Protette, Foreste e Sviluppo della Montagna	/		1 graduate in technical- scientific disciplines	1	5
4	Gessi Bolognesi	Management Authority for Parks and Biodiversity - Emilia Orientale	Area Ambiente e Biodiversità	4 graduates in technical- scientific disciplines 1 agricultural expert	5	1 humanities graduate	1	32
5a 5b 5c	Vena del Gesso Romagnola	Management Authority for Parks and Biodiversity - Romagna	Technical Office	1 forest graduate 1 geologist 2 naturalist graduates 1 worker	5	1 forest graduate 1 biologist	2	20
			Adiministrative Office	1 administrative graduate 2 accountants	3	1 administrative assistant	1	
6	Evaporiti San Leo	Management Authority for Parks and Biodiversity - Romagna	Technical Office	1 forest graduate 1 geologist 1 naturalist graduate 1 biologist 1 worker	5	1 forest graduate 1 biologist	2	5
			Adiministrative Office	1 administrative graduate 1 accountant	2	1 administrative assistant	1	
7	Gessi di Onferno	Management Authority for Parks and Biodiversity - Romagna	Technical Office	1 forest graduate 1 geologist 2 naturalist graduates 1 worker	5	1 forest graduate 1 biologist	2	5
			Adiministrative Office	1 administrative graduate 2 accountants	3	1 administrative assistant	1	
			TOTAL		47		17	88

	Funding							
n	C.S.	institutions	financial	financial resources annual current fund 2022			annual planned funding (for thee-years 2023-25)	
		regional / municipal / park authority	department / division / office	level of funding sources	current expenditure	capital expenditure	current expenditure	capital expenditure
1			EU	european		€ 50 000		€ 70 000
·	Alta Valle	Appennino Tosco-	MASE	national	€ 20 000	€ 60 000	€ 130 000	€ 400 000
	Secchia	Emiliano National Park	RER	regional		€ 50 000	€ 50 000	€ 200 000
		Park	Municipality	local	€ 15 000		€ 30 000	€ 30 000
2	Bassa Collina Reggiana	Management Authority for Parks and Biodiversity - Emilia Centrale	PNSP Collina Reggiana	regional/local	€ 5 000	€ 50 000	€ 20 000	€ 50 000
3	Gessi di Zola Predosa	Emilia-Romagna Regional Administration	RER	regional	€ 5 000	€ 30 000	€ 5 000	€ 30 000
4	Gessi Bolognesi	Management Authority for Parks and Biodiversity - Emilia Orientale	RER	regional	€ 90 000	€ 200 000	€ 270 000	€ 300 000
5a 5b 5c	Vella del Gesso	Management Authority for Parks and Biodiversity - Romagna	RER	regional	€ 300 000	€ 75 000	€ 300 000	€ 90 000
JC			Municipality	local	€ 50 000	€ 25 000	€ 80 000	€ 50 000
6	Evaporiti San Leo	Management Authority for Parks and Biodiversity - Romagna	RER	regional			€ 10 000	
7	Gessi di Onferno	Management Authority for Parks and Biodiversity - Romagna	RER	regional	€ 50 000		€ 50 000	€ 50 000
			Municipality	local		€ 5 000		€ 5 000
	EKCNA Office	Emilia-Romagna Regional Administration	RER	regional			€ 50 000	
				TOTAL	€ 535 000	€ 545 000	€ 995 000	€ 1 275 000
				main source	€ 450 000	€ 405 000	€ 705 000	€ 720 000
	% of funding p	provided by the main s	ource = Emilia-F	Romagna Region	84%	74%	71%	56%

The IUCN World Heritage technical evaluation mission to EKCNA was undertaken by Ms Gordana Beltram from 21 to 28 November 2022.





- CS.4, meeting at Museum L.Donini - Bologna, 27.11.2022-© Marco Pizziolo
- CS.5c, Marana former underground quarry - Brisighella, 24.11.2022- © Mauro Generali
- CS. 5b , Rio Basino cave - Borgo Rivola, 25.11.2022 © Cesare Micheletti
- CS. 6, meeting at Pedrini Theatre - Brisighella, 24.11.2022 © Marco Pizziolo





D. NUMBERS AND AREAS OF NOMINATED COMPONENT PARTS

7. Lastly, while the nomination dossier lists seven nominated component parts, the Panel has noted that nominated component part 5 is sub-divided into three separate nominated component parts. The serial nominated property therefore consists of nine separate nominated component parts. The Panel would thus be grateful if the State Party could please revise the list of nominated component parts accordingly, providing the names and areas (in ha) for each nominated component part



The numbering and naming of the component parts of the nominated serial property has been corrected in accordance with the operational guidelines. In particular, the three core areas of component part 5 have been renamed as follows:

- CS.5A "Vena del Gesso Romagnola-Monte Penzola",
- CS.5B "Vena del Gesso Romagnola-Monte del Casino",
- CS.5C "Vena del Gesso Romagnola-Monte Mauro".

This renaming makes it possible to keep the references in the text, tables and maps to the other component parts unaltered.

- Nomination document (Identification) § 1.D p.11
- Executive Summary, p.3

1.D **G**EOGRAPHICAL COORDINATES TO THE NEAREST SECOND

The geographical coordinates of the candidate Property, considered as a whole, are:

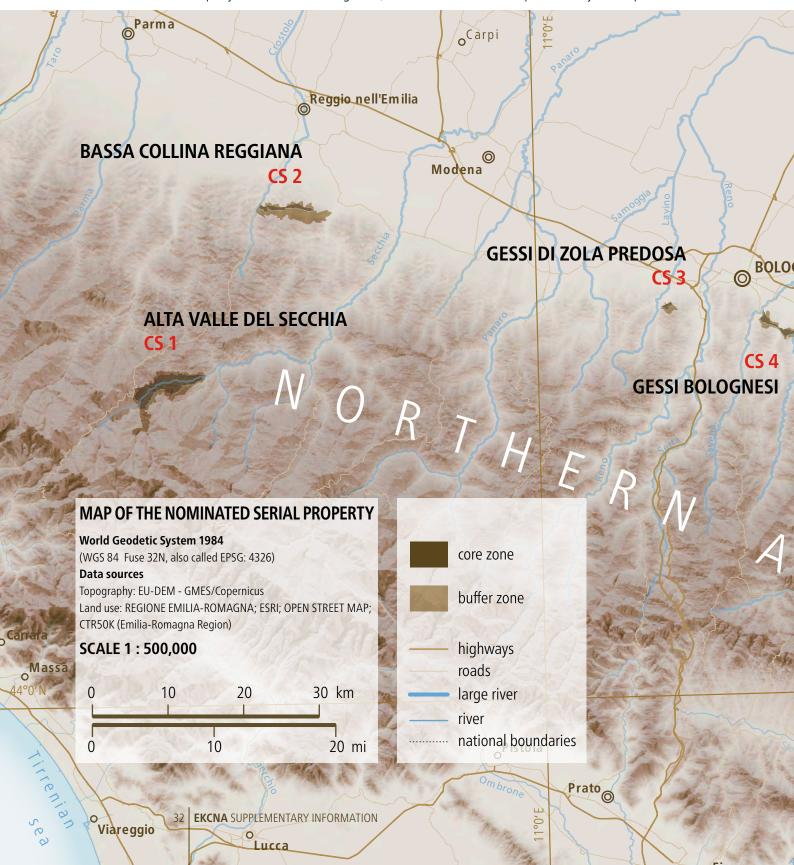
The entire nominated serial property	Latitude	Longitude
centroid	44° 13' 59" N	11° 27' 38" E
north-west vertex	44° 36' 09" N	10° 18' 53" E
south-eastern vertex	43° 51' 48" N	12° 36' 23" E

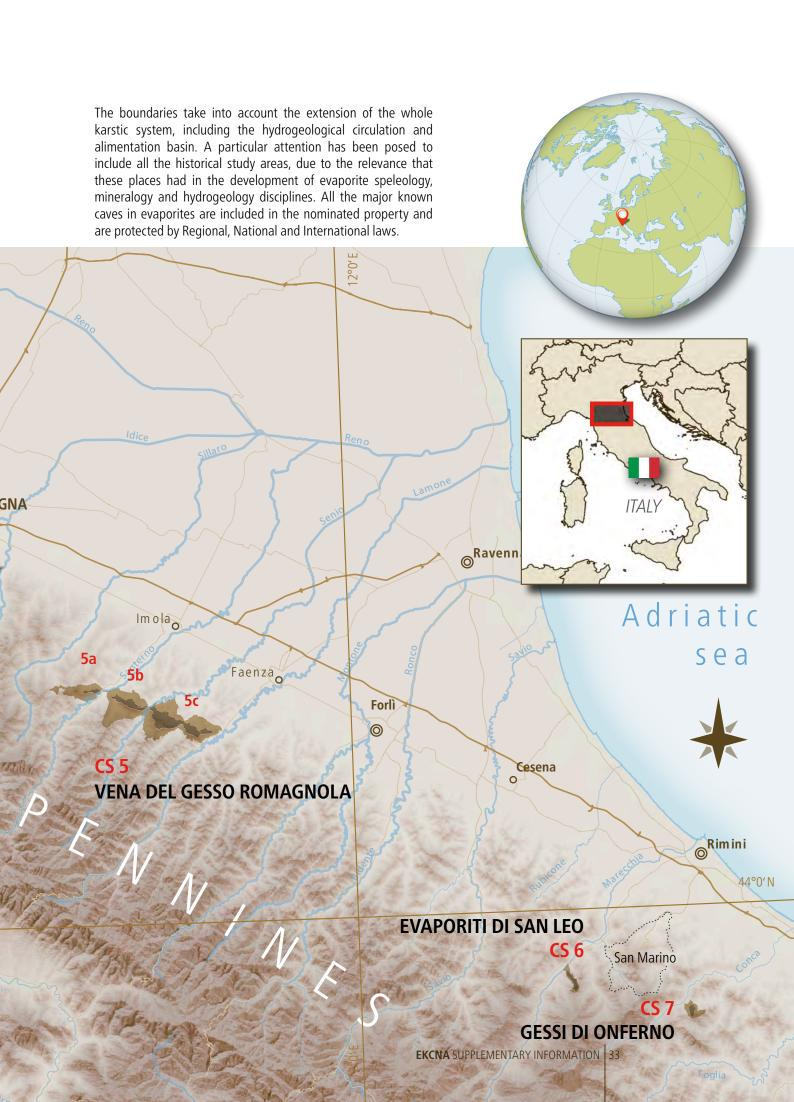
The coordinates of the centroid of each component site are as follows:

ID	Name of the component part	Latitude of the central point	Longitude of the central point	Area of nominated component part (ha)	Area of the Buffer Zone (ha)
c.s.1	Alta Valle Secchia	44° 21' 41" N	10° 23' 10" E	1596 ha	1294 ha
c.s.2	Bassa Collina Reggiana	44° 35' 06" N	10° 35' 56" E	274 ha	1385 ha
c.s.3	Gessi di Zola Predosa	44° 27' 40" N	11° 13' 13" E	57 ha	128 ha
c.s.4	Gessi Bolognesi	44° 26' 15" N	11° 24' 00" E	237 ha	325 ha
c.s.5a	Vena del Gesso Romagnola - M.te Penzola	44° 16' 44" N	11° 34' 22" E	70 ha	
c.s.5b	Vena del Gesso Romagnola - M.te del Casino	44° 15' 49" N	11° 37' 56" E	281 ha	4775 ha
c.s.5c	Vena del Gesso Romagnola - M.te Mauro	44° 14' 17" N	11° 42' 24" E	962 ha	
c.s.6	Evaporiti di San Leo	43° 55' 05" N	12° 20' 45" E	119 ha	165 ha
c.s.7	Gessi di Onferno	43° 52' 30" N	12° 32' 51" E	84 ha	276 ha
				3 680 ha	8 348 ha

 Coordinate Reference System: International ellipsoid - World Geodetic System 1984 (WGS84, also called EPSG:4326). The values are expressed in sexagesimal degrees (degrees, minutes, seconds) rounded to the nearest second.

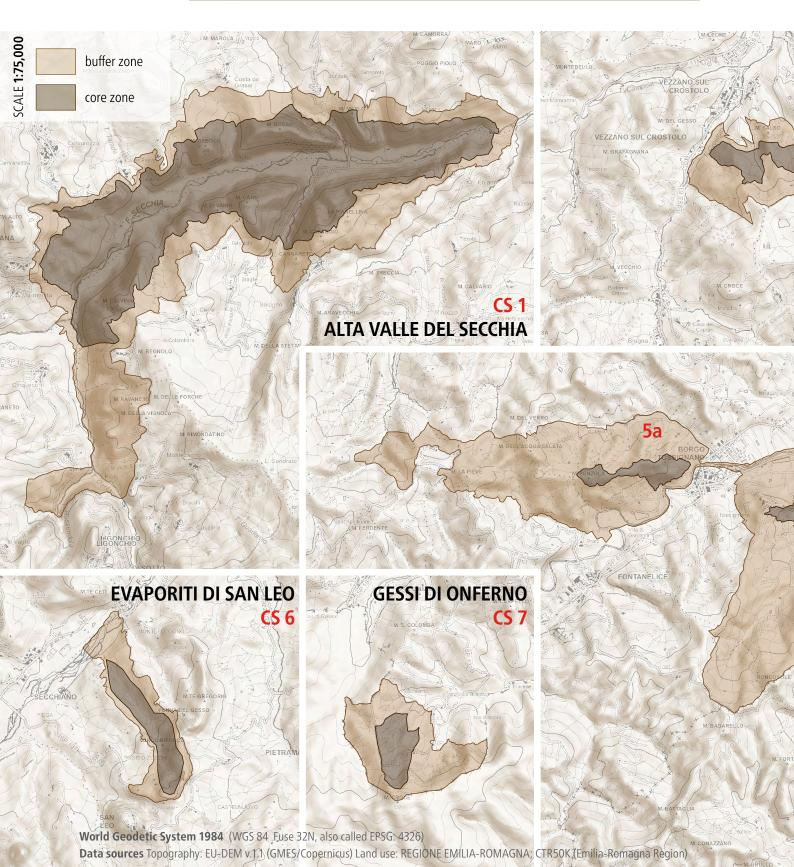
See detailed topographic maps of all component parts and their buffer zones in the Annex 1. The candidate area extends over a territory consisting of 9 component sites. It surrounds the entire straight ridge of evaporite outcrops that emerges on the northern slopes of the Apennines, from the "Vena del Gesso Romagnola" to the Secchia River Valley, which exposes, by erosion, some older evaporite deposits. The boundaries of the candidate Property extend also underground, to include the cavities produced by karst phenomena.



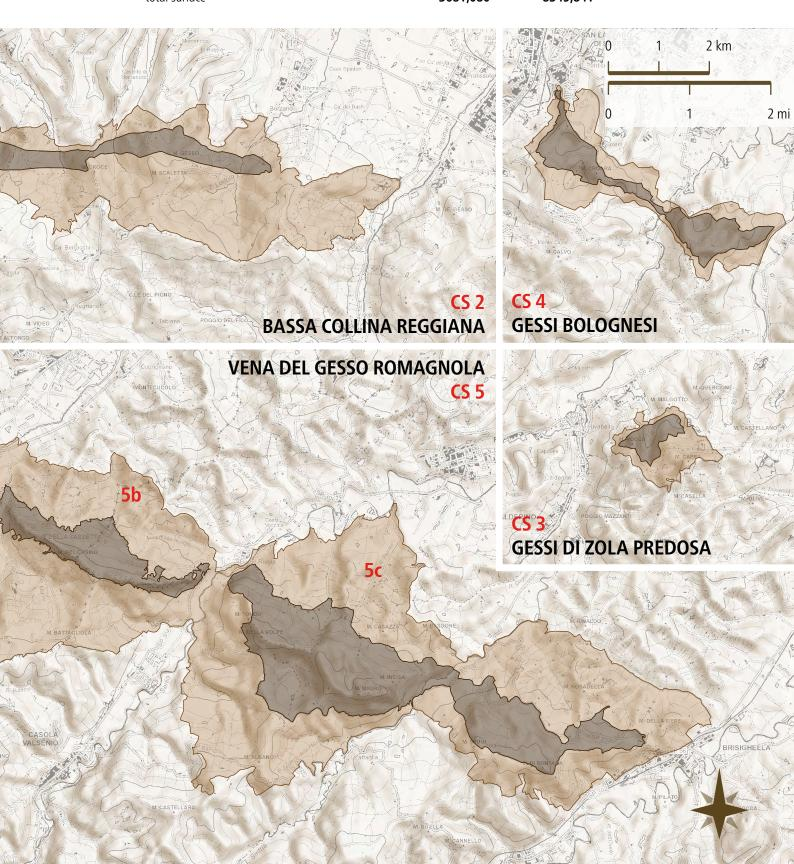


1.F Area of nominated property (Ha.) and proposed buffer zone (Ha.)

ID	Name of the component part	Area of nominated c.p. (ha)	Area of the Buffer Zone (ha)
c.s.1	Alta Valle del Secchia	1596,001	1292,320
c.s.2	Bassa Collina Reggiana	273,680	1384,753
c.s.3	Gessi di Zola Predosa	57,349	127,706
c.s.4	Gessi Bolognesi	237,225	325,109



ID	Name of the component part	Area of nominated c.p. (ha)	Area of the Buffer Zone (ha)
c.s.5a	Vena del Gesso Romagnola - M.te Penzola	69,900	
c.s.5b	Vena del Gesso Romagnola - M.te del Casino	281,352	4774,837
c.s.5c	Vena del Gesso Romagnola - M.te Mauro	961,763	
c.s.6	Evaporiti di San Leo	119,350	164,990
c.s.7	Gessi di Onferno	84,460	276,126
	total surface	3681.080	8345.841



DATA & MAPS

Comparative Analysis - Tables of quantitative data on:

Main geomorphological features in the karst system

Presence of large salt springs

Evolution of the karst system

Known speleothemes in the karst system

Known evaporite caves minerals

Minerogenetic mechanisms

Hydrogeology

Diapirism in the karst system

Significant post-depositional geological phenomena

Record of life

Current climate in the karst sites area (by Koeppen & Geiger, 2016)

World reference features

Age of the evaportite deposits

A. Index map

B. Maps of geo-attributes and protective designations

CS1 Alta Valle Secchia

CS2 Bassa Collina Reggiana

CS3 Gessi di Zola Predosa

CS4 Gessi Bolognesi

CS5 Vena del Gesso Romagnola (a. M.te Penzola, b. M.te del Casino, c. M.te Mauro)

CS6 Evaporiti di San Leo

CS7 Gessi di Onferno

C. Maps of prohibited activities

CS1 Alta Valle Secchia

CS2 Bassa Collina Reggiana

CS3 Gessi di Zola Predosa

CS4 Gessi Bolognesi

CS5 Vena del Gesso Romagnola (a. M.te Penzola, b. M.te del Casino, c. M.te Mauro)

CS6 Evaporiti di San Leo

CS7 Gessi di Onferno

	Co	mpar ng th	ative e c.s.	Anal	ysis - e seria	Inter al prop	r nal perty										xtern a world				
MAIN GEOMORPHOLOGICAL FEATURES IN THE KARST SYSTEM	C.S.1 - ALTA VALLE SECCHIA	C.S.2 - BASSA COLLINA REGGIANA	C.S.3 - GESSI DI ZOLA PREDOSA	C.S.4 - GESSI BOLOGNESI	C.S.5a,b,c - VENA DEL GESSO ROMAGNOLA	C.S.6 - EVAPORITI DI SAN LEO	C.S.7 - GESSI DI ONFERNO	EVAPORITIC KARST AND CAVES OF NORTHERN APENNINES	SANTA NINFA - SICILY - ITALY	VERZINO - CALABRIA - ITALY	PODOLIA - UKRAINE	HARZ - CENTRAL GERMANY	SORBAS - SPAIN	PINEGA - RUSSIA	KUNGUR - RUSSIA	DARHEDI (BIR AL GANHAM) - ALGERIA	NEW MEXICO - USA	NEUQUÉN - ARGENTINA	PUNTA ALEGRE - CUBA	KAVAJA - ALBANIA	
DOLINE	1	1	1	1	1	1	1	1	1	1	1	1	1	1	1	1	1	1	1	1	Ί
KARREN	1	1		1	1	1	1	1	1				1	1					1	1	T
KARRENFIELD																				1	T
SINKING STREAM				1	1	1	1	1	1				1	1			1			dd	Ī
PONOR																				dd	
KARST SPRING	1	1	1	1	1	1	1	1	1	1		1	1	1				1		1	
INTERMITTENT SPRING				1		1	1	1					1	1		1				dd	
SWALLOW HOLE				1	1	1	1	1	1		1	1	1	1			1	1	1	1	
EPIKARST				1	1			1	1										1	dd	
SHAFT				1	1			1	1	1		1	1	1		1	1	1	1	dd	
SOLUTION POCKET																				dd	
SCALLOPS	1	1		1	1	1	1	1					1	1			1			dd	
RIVER CANYON (ON SURFACE)					1			1					1							dd	
STEEPHEAD/BLIND VALLEY	1			1	1	1	1	1	1	1		1	1	1		1	1			1	
CANDLES (GYPSUM PINNACLES)	<u> </u>			1	1		Ш	1					1						Щ	1	_
EXTERNAL GYPSUM FLOWERS				1			Ш	1											1	dd	_
TUMULUS				1	1	L	Щ	1	1				1					L	<u> </u>	1	_
ROOFLESS CAVES	L			L_	1	1	1	1									L	L	<u> </u>	dd	_
LARGE COLLAPSE ROOM	1			1	_	_		1	_		ļ		1		1		1	<u> </u>	<u> </u>	dd	-
INTERBED GALLERY				1	1	1	1	1	1				1				<u> </u>	<u> </u>	<u> </u>	dd	_
MAMELONS (MAMMELLONI)				1	1	1	1	1			<u> </u>		1					<u> </u>		dd	
GYPSUM AND ANHYDRITE PROTRUSIONS NUMBER OF FORMS	7	4	2	16	15	11	11	19	10	4	2	5	15	9	2	4	7	4	6	dd 8	4
							1.71														

		mpar ong th										Comp									
PRESENCE OF LARGE SALT SPRINGS	C.S.1 - ALTA VALLE SECCHIA	C.S.2 - BASSA COLLINA REGGIANA	C.S.3 - GESSI DI ZOLA PREDOSA	C.S.4 - GESSI BOLOGNESI	C.S.5a,b,c - VENA DEL GESSO ROMAGNOLA	C.S.6 - EVAPORITI DI SAN LEO	C.S.7 - GESSI DI ONFERNO	EVAPORITIC KARST AND CAVES OF NORTHERN APENNINES	SANTA NINFA - SICILY - ITALY	VERZINO - CALABRIA - ITALY	PODOLIA - UKRAINE	HARZ - CENTRAL GERMANY	SORBAS - SPAIN	PINEGA - RUSSIA	KUNGUR - RUSSIA	DARHEDI (BIR AL GANHAM) - ALGERIA	NEW MEXICO - USA	NEUQUÉN - ARGENTINA	PUNTA ALEGRE - CUBA	KAVAJA - ALBANIA	SIVAS BASIN
SALT SPRINGS	1							1												1	1
PRESENCE OF SALT SPRINGS	1	0	0	0	0	0	0	1	0	0	0	0	0	0	0	0	0	0	0	1	1

EVOLU	ITION OF THE KARST SYSTEM						Inter al prop											s - Ex er the					
tipology	description	C.S.1 - ALTA VALLE SECCHIA	C.S.2 - BASSA COLLINA REGGIANA	C.S.3 - GESSI DI ZOLA PREDOSA	C.S.4 - GESSI BOLOGNESI	C.S.5a,b,c - VENA DEL GESSO ROMAGNOLA	C.S.6 - EVAPORITI DI SAN LEO	C.S.7 - GESSI DI ONFERNO	EVAPORITIC KARST AND CAVES OF NORTHERN APENNINES	CANTA MINICA CICIL VITALV	SANTA MINFA - SICILY - ITALY	VERZINO - CALABRIA - ITALY	PODOLIA - UKRAINE	HARZ - CENTRAL GERMANY	SORBAS - SPAIN	PINEGA - RUSSIA	KUNGUR - RUSSIA	DARHEDI (BIR AL GANHAM) - ALGERIA	NEW MEXICO - USA	NEUQUÉN - ARGENTINA	PUNTA ALEGRE - CUBA	KAVAJA - ALBANIA	SIVAS BASIN
INTRASTRATAL EVAPORITE KARST	After burial by younger sediments, karstification in evaporites may be initiated at any of the stages of intrastratal development, particularly at some stage en route back to the surface. Where poorly permeable clays or shales surround evaporites in a stratified sequence, intrastratal karst may not develop at all, and any considerable karstification will not commence until the soluble unit is exposed to the surface. The entire sequence of intrastratal karst types includes deep-seated karst, subjacent karst, and entrenched karst. They differ according to the degree to which the evaporite units are covered by overlying rocks, and hence according to the hydrogeological setting												1	1									
DEEP-SEATED EVAPORITE KARST	Deep-seated karst is not evident at the surface, and the soluble rock is not exposed. Its development is favoured where the evaporite units are sandwiched between or intercalated with carbonate or siliciclastic aquifers (Klimchouk, 2000). Dissolution may be initiated by two different hydrogeological mechanisms. In the first, transverse hydraulic communication, usually ascending, across a gypsum unit, is established between the two surrounding aquifers, giving rise to maze cave patterns, provided that the proper structural prerequisites exist.													1									
EPIGENIC ACTIVE EVAPORITE KARST	Active dissolution of evaporite rocks by infiltrating waters	1	1	1	1	1	1	1	1		1	1			1	1	1	1	1	1	1	1	1
KARST	Ancient inactive karst conduits now exposed at the surface or in underground mines, filled with sediments and locally reemptied by recent infiltration waters			1		1			1	1													
KARST IN ALABASTRINE GYPSUM	Active dissolution of alabastrine gypsum after anhydrite formed at the expenses of selenite rocks by burial diagenesis						1	1	1														1
KARST IN CAP ROCK-LIKE SULFATE	Active dissolution of residual sulfate rocks formed by halite dissolution	1							1												1		1
KARST IN CLASTIC GYPSUM ROCKS MAJOR	Active dissolution of clastic gypsum rocks formed by turbidite and mass-flow processes Evolution of caves is strongly influenced by						1	1	1			1											1
EVOLUTION BY ROCK FALL AND COLLAPSE	collapse structures and rock fall because of the strong tectonic deformation of the host evaporite rock	1							1														1
KARST INFLUENCED BY MINERALOGY AND HYDRATION PROCESSES	The development of karst conduits is restricted to areas where anydrite is actively hydrated to form gypsum	1							1														1
	NUMBER OF TYPOLOGIES REPRESENTATIVENESS		1 11%	2 22%	1 11%	2 22%	3 33%	33%	78		1 1% 2	2 22%	1 11%	2 22%	1 11%	1 11%	1 11%	1 11%	1 11%	1 11%	2 22%	1 11%	6 67%

			ative e c.s.									Comp amon									
KNOWN SPELEOTHEMES IN THE KARST SYSTEM	C.S.1 - ALTA VALLE SECCHIA	C.S.2 - BASSA COLLINA REGGIANA	C.S.3 - GESSI DI ZOLA PREDOSA	C.S.4 - GESSI BOLOGNESI	C.S.5a,b,c - VENA DEL GESSO ROMAGNOLA	C.S.6 - EVAPORITI DI SAN LEO	C.S.7 - GESSI DI ONFERNO	EVAPORITIC KARST AND CAVES OF NORTHERN APENNINES	SANTA NINFA - SICILY - ITALY	VERZINO - CALABRIA - ITALY	PODOLIA - UKRAINE	HARZ - CENTRAL GERMANY	SORBAS - SPAIN	PINEGA - RUSSIA	KUNGUR - RUSSIA	DARHEDI (BIR AL GANHAM) - ALGERIA	NEW MEXICO - USA	NEUQUÉN - ARGENTINA	PUNTA ALE GRE - CUBA	KAVAJA - ALBANIA	NIS DANS D
ANTHODITES (GYPSUM)				1	1			1	1		1		1							dd	d
ANTIGRAVITATIVE TUBULARS ANTHROPOGENIC MICROCRYSTAL AGGREGATES							_								1					dd	d
(GYPSUM)				1	1	1	1	1	1											dd	d
BALLS (GYPSUM)													1							dd	d
BIOGENIC FLOWSTONE										1										dd	d
BOXWORK CAVE BUBBLES /EMI-BUBBLES					1			1		1										dd dd	
CALCITE BLADES				1	1			1	1	<u> </u>									1	dd	d
CAVE PEARLS (CALCITE)			1	1	1			1	Ė										Ė	dd	d
COATINGS	1			1	1	1	1	1												dd	d
COINS (GYPSUM)	<u> </u>			1	1	1	1	1											<u> </u>	dd	
COLUMNS (CALCITE) CONULITES				1	1	1	1	1												dd dd	d
CORALLOIDS				1	1	1	1	1	1	1			1		1	1		1		dd	
CHRISTMAS TREE (CALCITE-GYPSUM)								-									1			dd	d
CRUSTS				1	1			1												dd	d
DEFLECTED STALACTITES DRAPERIES				1	1			1									1			dd	d
EPITAXIAL GYPSUM CRYSTALS					1		\vdash	1	1											dd dd	d
FIBROUS SPELEOTHEMS			1	1	1			1	-											dd	d
FIR (GYPSUM)													1							dd	
FLOWSTONE (CALCITE)	1	1	1	1	1	1	1	1	1	1										dd	
FLOWERS (GYPSUM) FOLIA		1	1	1	1			1	1											dd dd	_
HELICTITES									1											dd	
HOLLOW STALAGMITES									Ė				1				1			dd	
LEATHER (GYPSUM)												1								dd	
MEGACRYSTALS (GYPSUM)			1	1	1			1	1											dd	d
MICROCRYSTAL OVERGROWTH ALONG MAIN EXFOLIANTION PLANES (GYPSUM)			1	1	1			1	1		1		1							dd	d
MOONMILK				1				1												dd	d
MUD CRACKS				1	1			1												dd	_
POOL FINGERS (CALCITE)					1			1												dd	_
PORCUPINE (GYPSUM)												1		1			1		1	dd	_
POWDER CAVE RAFTS (CALCITE/GYPSUM)				1	1			1				1					1			dd dd	_
RIMS				<u>'</u>	1			1	1											dd	_
RIMSTONE DAMS	1		1	1	1			1	1	1										dd	d
ROOTSICLES				1				1	1				1							dd	
ROSES (GYPSUM) SERICOLITE			1	1	1			1												dd dd	_
SHOWERHEADS			-	<u> </u>	'			'					1							dd	
SPLASH DEPOSITS	1		1	1	1	1	1	1	1											dd	
STALACTITES			1	1	1	1	1	1	1				1							dd	
STALAGMITES TOWER COMES	<u> </u>		1	1	1		\sqcup	1	1	-			1			<u> </u>	<u> </u>	<u> </u>	<u> </u>	dd	
TOWER CONES TRAYS				1	1		\vdash	1								1			1	dd dd	_
	1	1	1		l	Ì	1		I	I	İ	1	1	I	Ì	1	I	İ.	1	ua	1

dd = data deficient

	Co	mpar	ative e c.s.	Anal	ysis - e seria	Inter al prop	r nal perty					Comp									
KNOWN EVAPORITE CAVES MINERALS	C.S.1 - ALTA VALLE SECCHIA	C.S.2 - BASSA COLLINA REGGIANA	C.S.3 - GESSI DI ZOLA PREDOSA	C.S.4 - GESSI BOLOGNESI	C.S.5a,b,c - VENA DEL GESSO ROMAGNOLA	C.S.6 - EVAPORITI DI SAN LEO	C.S.7 - GESSI DI ONFERNO	EVAPORITIC KARST AND CAVES OF NORTHERN APENNINES	SANTA NINFA - SICILY - ITALY	VERZINO - CALABRIA - ITALY	PODOLIA - UKRAINE	HARZ - CENTRAL GERMANY	SORBAS - SPAIN	PINEGA - RUSSIA	KUNGUR - RUSSIA	DARHEDI (BIR AL GANHAM) - ALGERIA	NEW MEXICO - USA	NEUQUÉN - ARGENTINA	PUNTA ALEGRE - CUBA	KAVAJA - ALBANIA	SIVAS BASIN
ANHYDRITE				1				1				1								dd	dd
ARAGONITE															1					dd	dd
ASBOLANE											1								1	dd	dd
BASSANITE BIRNESSITE																			1	dd dd	dd dd
BLÖDITE															1					dd	dd
BROCHANTITE	1							1							·					dd	dd
BRUSHITE				1				1												dd	dd
BUSERITE															1					dd	dd
CALCITE	1				1	1	1	1		1	1	1								dd	dd
CELESTITE										1					1					dd	dd
CHALCEDONY															1					dd	dd
CHLOROMAGNESITE	4			1				1												dd	dd
CLINOCHLORE	1							1												dd	dd
DEVILLINE DOLOMITE	1			1				1			1	1			1					dd	dd
EPSOMITE				1				1			1	ı			1					dd dd	dd dd
FLUORAPATITE				-				-	1											dd	dd
GAYLUSSITE									<u> </u>		1				1					dd	dd
GLAUBERITE											<u> </u>				'					dd	dd
GOETHITE				1				1							1					dd	dd
GYPSUM	1	1	1	1		1	1	1	1		1	1		1	1		1	1		dd	dd
HALITE											1				1					dd	dd
HEMATITE				1				1												dd	-
HOWLITE															1					dd	-
HYDROXYLAPATITE	1			1				1	1		1			1	1					dd	
ICE INDERITE	1			1				1			1			1	1					dd dd	-
INYOITE															1					dd	
JAROSITE											1									dd	-
LEPIDOCROCITE				1				1			Ė									dd	-
LIMONITE				1				1												dd	
MAGNESITE	1							1												dd	
MIRABILITE				1				1							1					dd	
OPAL	1			1				1												dd	_
QUARTZ					1			1												dd	
RHODOCHROSITE							-				1									dd	
ROMANECITE SULFUR					1	1	1	1	1	1	1									dd dd	
SYLVITE					-	1	1	-	<u> </u>	-						1				dd	_
THENARDITE														1		Ė				dd	_
ULEXITE															1					dd	
AL-OXIDES (UNDIFFERENTIATED)										1										dd	
FE-OXIDES/HYDROXIDES (UNDIFFERENTIATED)	1		1	1	1			1		1	1									dd	dd
MN-OXIDES (UNDIFFERENTIATED)	1			1				1			1				1					dd	_
NUMBER OF MINERALS			2		4	3	3	22	_	5	12	4	0	3	16		1	1	1	0	0
REPRESENTATIVENESS	22%	2%	4%	33%	9%	7%	7%	49%	9%	11%	27%	9%	0%	7%	36%	2%	2%		2% = dat		

REDOX REACTIONS 1				ative e c.s.														terna world				
HYDRATION		C.S.1 - ALTA VALLE SECCHIA	C.S.2 - BASSA COLLINA REGGIANA	C.S.3 - GESSI DI ZOLA PREDOSA	C.S.4 - GESSI BOLOGNESI	C.S.5a,b,c - VENA DEL GESSO ROMAGNOLA	C.S.6 - EVAPORITI DI SAN LEO	C.S.7 - GESSI DI ONFERNO	EVAPORITIC KARST AND CAVES OF NORTHERN APENNINES	SANTA NINFA - SICILY - ITALY	VERZINO - CALABRIA - ITALY	PODOLIA - UKRAINE	HARZ - CENTRAL GERMANY	SORBAS - SPAIN	PINEGA - RUSSIA	KUNGUR - RUSSIA	DARHEDI (BIR AL GANHAM) - ALGERIA	NEW MEXICO - USA	NEUQUÉN - ARGENTINA	PUNTA ALEGRE - CUBA	KAVAJA - ALBANIA	SIVAS BASIN
HYDRATION	EVAPORATION	1	1	1	1	1	1	1	1	1	1	1	1	1		1	1	1		1	1	1
INCONGRUENT DISSOLUTION		1							1				1								dd	dd
REDOX REACTIONS 1		1							1											1		
SEGREGATION 1 <th< td=""><td>INCONGRUENT DISSOLUTION</td><td></td><td>1</td><td>1</td><td>1</td><td>1</td><td></td><td></td><td>1</td><td>1</td><td>1</td><td></td><td></td><td>1</td><td></td><td></td><td></td><td></td><td>1</td><td>1</td><td>dd</td><td>dd</td></th<>	INCONGRUENT DISSOLUTION		1	1	1	1			1	1	1			1					1	1	dd	dd
FREEZING		1		1	1	1	1	1	1	1	1	1		1		1						
FREEZING	SEGREGATION														1	1						dd
ANTROPOGENIC PROCESSES 1	FREEZING	1			1				1						1	1						
NUMBER OF MINEROGENETIC MECHANISMS 6 2 3 6 3 2 2 8 3 4 2 2 3 2 4 2 1 1 3 1 1		1			1				1		1						1					dd
					1				1												dd	dd
	NUMBER OF MINEROGENETIC MECHANISMS	6	2	3	6	3	2	2	8	3	4	2	2	3	2	4	2	1	1	3	1	1
		67%	22%	33%	67%			-	_	33%	44%	22%	_	33%		44%	_	11%	11%	33%	11%	11%

			ative e c.s.												nalysi: all ove						
HYDROGEOLOGY	C.S.1 - ALTA VALLE SECCHIA	C.S.2 - BASSA COLLINA REGGIANA	C.S.3 - GESSI DI ZOLA PREDOSA	C.S.4 - GESSI BOLOGNESI	C.S.5a,b,c - VENA DEL GESSO ROMAGNOLA	C.S.6 - EVAPORITI DI SAN LEO	C.S.7 - GESSI DI ONFERNO	EVAPORITIC KARST AND CAVES OF NORTHERN APENNINES	SANTA NINFA - SICILY - ITALY	VERZINO - CALABRIA - ITALY	PODOLIA - UKRAINE	HARZ - CENTRAL GERMANY	SORBAS - SPAIN	PINEGA - RUSSIA	KUNGUR - RUSSIA	DARHEDI (BIR AL GANHAM) - ALGERIA	NEW MEXICO - USA	NEUQUÉN - ARGENTINA	PUNTA ALEGRE - CUBA	KAVAJA - ALBANIA	SIVAS BASIN
HYPOGEAN BENDS	1							1													dd
ANTIGRAVITATIVE GALLERIES			1	1	1			1	1	1			1							dd	dd
SUBMERGED CONDUIT				1	1			1	1		1	1							1	dd	dd
UNDERGROUND CANYON	1	1	1	1	1	1	1	1	1	1			1	1		1	1	1		dd	dd
NUMBER OF HYDROGEOLOGIC PHENOMENA		1	2	3	3	1	1	4	3	2	1	1	2	1	0	1	1	1	1	0	0
REPRESENTATIVENESS	50%	25%	50%	75%	75%	25%	25%	100%	75%	50%	25%	25%	50%	25%	0%	25%	25%	25%	25%	0%	0%

dd = data deficient

	Co	mpar ong th	ative e c.s.	Anal of the	ysis e seri	- Inter al pro	r nal perty						oarating the								
DIAPIRISM IN THE KARST SYSTEM	C.S.1 - ALTA VALLE SECCHIA	C.S.2 - BASSA COLLINA REGGIANA	C.S.3 - GESSI DI ZOLA PREDOSA	C.S.4 - GESSI BOLOGNESI	C.S.5a,b,c - VENA DEL GESSO ROMAGNOLA	C.S.6 - EVAPORITI DI SAN LEO	C.S.7 - GESSI DI ONFERNO	EVAPORITIC KARST AND CAVES OF NORTHERN APENNINES	SANTA NINFA - SICILY - ITALY	VERZINO - CALABRIA - ITALY	PODOLIA - UKRAINE	HARZ - CENTRAL GERMANY	SORBAS - SPAIN	PINEGA - RUSSIA	KUNGUR - RUSSIA	DARHEDI (BIR AL GANHAM) - ALGERIA	NEW MEXICO - USA	NEUQUÉN - ARGENTINA	PUNTA ALEGRE - CUBA	KAVAJA - ALBANIA	SIVAS BASIN
DIAPIR PRESENCE OF DIAPIRS	1	0	0	0	0	0	0	1	0	0	0	0	0	0	0	0	0	0	1	0	1
	Co	mpar	ative	Anal of the	ysis e seri	- Inter	r nal pertv						oarating the								
SIGNIFICANT POST-DEPOSITIONAL GEOLOGICAL PHENOMENA	C.S.1 - ALTA VALLE SECCHIA	C.S.2 - BASSA COLLINA REGGIANA	C.S.3 - GESSI DI ZOLA PREDOSA	C.S.4 - GESSI BOLOGNESI	C.S.5a,b,c - VENA DEL GESSO ROMAGNOLA	C.S.6 - EVAPORITI DI SAN LEO	C.S.7 - GESSI DI ONFERNO	EVAPORITIC KARST AND CAVES OF NORTHERN APENNINES	SANTA NINFA - SICILY - ITALY	VERZINO - CALABRIA - ITALY	PODOLIA - UKRAINE	HARZ - CENTRAL GERMANY	SORBAS - SPAIN	PINEGA - RUSSIA	KUNGUR - RUSSIA	DARHEDI (BIR AL GANHAM) - ALGERIA	NEW MEXICO - USA	NEUQUÉN - ARGENTINA	PUNTA ALEGRE - CUBA	KAVAJA - ALBANIA	SIVAS BASIN
SIGNIFICANT POST-DEPOSITIONAL GEOLOGICAL PHENOMENA				1				1		1		1								1	1
NUMBER OF PHENOMENA	0	0	0	1	0	0	0	1	0	1	0	1	0	0	0	0	0	0	0	1	1
				Anal of the									oaration								
RECORD OF LIFE SYN-DEPOSITIONAL PALAEONTOLOGY	C.S.1 - ALTA VALLE SECCHIA	C.S.2 - BASSA COLLINA REGGIANA	C.S.3 - GESSI DI ZOLA PREDOSA	C.S.4 - GESSI BOLOGNESI	C.S.5a,b,c - VENA DEL GESSO ROMAGNOLA	C.S.6 - EVAPORITI DI SAN LEO	C.S.7 - GESSI DI ONFERNO	EVAPORITIC KARST AND CAVES OF NORTHERN APENNINES	SANTA NINFA - SICILY - ITALY	VERZINO - CALABRIA - ITALY	PODOLIA - UKRAINE	HARZ - CENTRAL GERMANY	SORBAS - SPAIN	PINEGA - RUSSIA	KUNGUR - RUSSIA	DARHEDI (BIR AL GANHAM) - ALGERIA	NEW MEXICO - USA	NEUQUÉN - ARGENTINA	PUNTA ALEGRE - CUBA	KAVAJA - ALBANIA	SIVAS BASIN
POST-DEPOSITIONAL PALAEON TOLOGY FEATURES DESCRIBED FOR THE FIRST TIME	0	0	0	1 0	1	0	0	1 1	0	0	0	0	0	0	0	0	0	0	0	0	0
ONE-OF-ITS-KIND FEATURES		0	0	1	0	0	0	1	0	0	0	0	0	0	0	0	0	0	0	0	0

D TYPOLOGY DESCRIPTION TO SEMANDER CLIMATE TO SEMANDER CLIMATE TO SEMAND C		CURRENT	CLIMATE IN THE KARST SITES AREA (by Koeppen & Geiger, 2016)				Analy of the								Comp amon				s - Ex er the					
AT TROPICAL IROPICAL RIPOPICAL MICES COMMATE	ID	TVPOLOCV	DESCRIPTION	.S.1 - ALTA VALLE SECCHIA	.S.2 - BASSA COLLINA REGGIANA	.S.3 - GESSI DI ZOLA PREDOSA	.S.4 - GESSI BOLOGNESI	.S.5a,b,c - VENA DEL GESSO ROMAGNOLA	.S.6 - EVAPORITI DI SAN LEO	.S.7 - GESSI DI ONFERNO	VAPORITIC KARST AND CAVES OF NORTHERN APENNINES	ANTA NINFA - SICILY - ITALY	ERZINO - CALABRIA - ITALY	ODOLIA - UKRAINE		ORBAS - SPAIN	INEGA - RUSSIA	UNGUR - RUSSIA	ARHEDI (BIR AL GANHAM) - ALGERIA	EW MEXICO - USA	EUQUÉN - ARGENTINA	UNTA ALEGRE - CUBA	AVAJA - ALBANIA	SIVAS BASIN
Am				S	S	S	S	S	S	S	ú	S	>	۵	<u> </u>	S	<u> </u>			Z	Z		<u>×</u>	S
ASS TROPICAL TROPICAL WETAND DRY																								
AWA TROPICAL SAVANNE																								
BSN DRY																						1		
BSK DRY COLD SEMI-ARID CLIMATE BWH DRY HOT DESERT CLIMATE BW DRY HOT DESERT CLIMATE CIG TEMPERATE HUMID SUBTROPICAL CLIMATE CIG TEMPERATE TEMPERATE OCEANIC CLIMATE CIG TEMPERATE TEMPERATE OCEANIC CLIMATE CIG TEMPERATE TO THE COLOR CLIMATE CIG TEMPERATE TO THE COLOR CLIMATE CIG TEMPERATE TO THE COLOR CLIMATE CIG TEMPERATE TO THE COLOR CLIMATE CIG TEMPERATE TO THE CLIMATE CSb TEMPERATE TO THE CLIMATE CSb TEMPERATE TO THE CLIMATE CSc TEMPERATE COLOR CLIMATE CSc TEMPERATE TO THE CLIMATE CWC TEMPERATE COLOR SUMMER MEDITERRANEAN CLIMATE CWC TEMPERATE CLIMATE CWC CONTINENTAL CLIMATE CWC CONTINENTAL CLIMATE CWC CONTINENTAL CUCUMATE CLIMATE CWC TEMPERATE CLIMATE CUCUMATE CU																								
BWM DRY			1													1				1				
DRY OLD DESERT CLIMATE			:																					
TEMPERATE HUMIO SUBITIOPICAL CLIMATE			COLD DESERT CLIMATE																		1			
CC. TEMPERATE CSS 1 TEMPERATE CSS 1 TEMPERATE CSC 1 TEMPERATE CSC 1 TEMPERATE CSC 1 TEMPERATE CSC 1 TEMPERATE CSC 1 TEMPERATE COLD SUMMER MEDITERRANEAN CLIMATE CSC 1 TEMPERATE COLD SUMMER MEDITERRANEAN CLIMATE CWA TEMPERATE COLD SUMMER MEDITERRANEAN CLIMATE CWB 1 TEMPERATE COLD SUMMER MEDITERRANEAN CLIMATE CWB 1 TEMPERATE COLD SUMMER MEDITERRANEAN CLIMATE CWB 1 TEMPERATE COLD SUMMER MEDITERRANEAN CLIMATE CWB 1 TEMPERATE COLD SUBTROPICAL HIGHLAND CLIMATE DIA CONTINENTAL	Cfa	TEMPERATE	HUMID SUBTROPICAL CLIMATE		1	1	1	1	1	1	1													
Sab TEMPERATE MARM-SUMMER MEDITERRANCAN CLIMATE	Cfb	TEMPERATE	TEMPERATE OCEANIC CLIMATE											1	1									
TEMPERATE WARM-SUMMER MEDITERRANEAN CLIMATE 1	Cfc	TEMPERATE	SUBPOLAR OCEANIC CLIMATE																					
Continental Continental	Csa											1	1						1				1	
Continental Continental	Csb	TEMPERATE	WARM-SUMMER MEDITERRANEAN CLIMATE	1							1													
CWD TEMPERATE CWD TEMPERATE CWD TEMPERATE SUBTROPICAL HIGHLAND CLIMATE DIG: CONTINENTAL HOT-SUMMER HUMID CONTINENTAL CLIMATE DIG: CONTINENTAL	Csc	TEMPERATE	COLD-SUMMER MEDITERRANEAN CLIMATE																					
CONTINENTAL COLD SUBTROPICAL HIGHLAND CLIMATE	Cwa	TEMPERATE																						
DÍA CONTINENTAL WARM-SUMMER HUMID CONTINENTAL CLIMATE DÍB CONTINENTAL WARM-SUMMER HUMID CONTINENTAL CLIMATE DÍG CONTINENTAL WARM-SUMMER HUMID CONTINENTAL CLIMATE DÍG CONTINENTAL SURBACTIC CLIMATE DÍG CONTINENTAL EXTREMELY COLD SUBACTIC CLIMATE DSA CONTINENTAL DSA CONTIN	Cwb	TEMPERATE	SUBTROPICAL HIGHLAND CLIMATE																					
Dit CONTINENTAL WARM-SUMMER HUMID CONTINENTAL CLIMATE																								
DIC CONTINENTAL SUBARCTIC CLIMATE DIG CONTINENTAL EXTREMELY COLD SUBARCTIC CLIMATE DSa CONTINENTAL HUMID CONTINENTAL DSb CONTINENTAL HUMID CONTINENTAL DSC CONTINENTAL MEDITERRANEAN-INFLUENCED WARM-SUMMER HUMID CONTINENTAL CLIMATE DSC CONTINENTAL MEDITERRANEAN-INFLUENCED SUBARCTIC CLIMATE DSC CONTINENTAL COLD SUBARCTIC CLIMATE DWA CONTINENTAL COLD SUBARCTIC CLIMATE DWA CONTINENTAL COLD SUBARCTIC CLIMATE DWA CONTINENTAL CLIMATE DWA CONT																								
DITEMPLIES DE CONTINENTAL EXTREMELY COLD SUBARCTIC CLIMATE DSB CONTINENTAL MEDITERRANEAN-INFLUENCED HOT-SUMMER HUMID CONTINENTAL DSC CONTINENTAL MEDITERRANEAN-INFLUENCED WARM-SUMMER HUMID CONTINENTAL DSC CONTINENTAL MEDITERRANEAN-INFLUENCED SUBARCTIC CLIMATE DSG CONTINENTAL MEDITERRANEAN-INFLUENCED EXTREMELY COLD SUBARCTIC CLIMATE DWA CONTINENTAL CLIMATE DWA CONTINENTAL CLIMATE DWA CONTINENTAL CLIMATE DWA CONTINENTAL CLIMATE DWA CONTINENTAL CLIMATE DWA CONTINENTAL CLIMATE DWA CONTINENTAL CLIMATE DWA CONTINENTAL CLIMATE TUNDRA CLIMATE TUNDRA CLIMATE TUNDRA CLIMATE TUNDRA CLIMATE TUNDRA CLIMATE TUNDRA CLIMATE TUNDRA CLIMATE NUMBER OF CLIMATE Representativeness of tropical climates Representativeness of dry climates Representativeness of oplar and alpine climates Representativeness of polar													1				1							
DSa CONTINENTAL MEDITERRANEAN-INFLUENCED HOT-SUMMER HUMID CONTINENTAL DSC CONTINENTAL MEDITERRANEAN-INFLUENCED WARM-SUMMER HUMID CONTINENTAL DSC CONTINENTAL MEDITERRANEAN-INFLUENCED SUBARCTIC CLIMATE DSG CONTINENTAL COLD SUBARCTIC CLIMATE DWA CONTINENTAL CONTINENTAL CLIMATE DWA CONTINENTAL CLIMATE TUNDRA CLIMATE TUNDRA CLIMATE TUNDRA CLIMATE NUMBER OF CLIMATE ZONES 1 1 1 1 1 1 1 2 1 1 1 1 1 1 1 1 1 1 1																	1							
DSS CONTINENTAL HUMID CONTINENTAL DSC CONTINENTAL MEDITERRANEAN-INFLUENCED WARM-SUMMER HUMID CONTINENTAL CLIMATE DSG CONTINENTAL CLIMATE DWA CONTINENTAL CONTINENTAL CLIMATE DWA CONTINENTAL CLIMATE DWA CONTINENTAL CLIMATE DWA CONTINENTAL CLIMATE DWA CONTINENTAL CLIMATE DWA CONTINENTAL CLIMATE DWA CONTINENTAL CLIMATE DWA CONTINENTAL CLIMATE DWA CONTINENTAL CLIMATE DWA CONTINENTAL CLIMATE DWA CONTINENTAL CLIMATE DWA CONTINENTAL CLIMATE DWA CONTINENTAL CLIMATE DWA CONTINENTAL CLIMATE DWA CONTINENTAL CLIMATE DWA CONTINENTAL CLIMATE DWA CONTINENTAL CLIMATE DWA CONTINENTAL CLIMATE DWA CONTINENTAL CLIMATE DWA CONTINENTAL CLIMATE TUNDRA CLIMATE TUNDRA CLIMATE TUNDRA CLIMATE TUNDRA CLIMATE NUMBER OF CLIMATE ZONES 1 1 1 1 1 1 1 1 1 1 1 1 1 1 1 1 1 1 1	Dīa	CONTINENTAL																						
DSC CONTINENTAL DSC CONTINENTAL DSG CONTINENTAL DSG CONTINENTAL DSG CONTINENTAL DSG CONTINENTAL DSG CONTINENTAL DWA CO	Dsa		HUMID CONTINENTAL																					
DSC CONTINENTAL DSG CONTINENTAL DSG CONTINENTAL DWA CO	Dsb	CONTINENTAL	HUMID CONTINENTAL																					1
DWa CONTINENTAL COLD SUBARCTIC CLIMATE	Dsc	CONTINENTAL	CLIMATE																					
DWD CONTINENTAL CONTINENTAL CONTINENTAL CONTINENTAL CONTINENTAL CONTINENTAL CONTINENTAL CONTINENTAL CONTINENTAL MONSOON-INFLUENCED SUBARCTIC CLIMATE DWD CONTINENTAL MONSOON-INFLUENCED SUBARCTIC CLIMATE DWD CONTINENTAL MONSOON-INFLUENCED EXTREMELY COLD SUBARCTIC CLIMATE TUNDRA CLIMATE TUNDRA CLIMATE ICE CAP CLIMATE ICE CAP CLIMATE NUMBER OF CLIMATE ZONES 1 1 1 1 1 1 1 1 1 1 1 1 1 1 1 1 1 1 1	Dsd	CONTINENTAL	COLD SUBARCTIC CLIMATE																					
DWC CONTINENTAL CLIMATE DWC CONTINENTAL MONSOON-INFLUENCED SUBARCTIC CLIMATE DWC CONTINENTAL MONSOON-INFLUENCED EXTREMELY COLD SUBARCTIC CLIMATE TUNDRA CLI	Dwa	CONTINENTAL	CONTINENTAL CLIMATE																					
Dwd CONTINENTAL MONSOON-INFLUENCED EXTREMELY COLD SUBARCTIC CLIMATE TUNDRA CLIMAT			CONTINENTAL CLIMATE																					
SUBARCTIC CLIMATE	DWC	CONTINENTAL																						
ALPINE POLAR AND ALPINE Color Col	Dwd																							
ALPINE ICE CAP CLIMATE	EF	ALPINE	TUNDRA CLIMATE																					
Representativeness of tropical climates Representativeness of dry climates Representativeness of temperate climates Representativeness of continental climates Representativeness of polar and alpine climates	ET																							
Representativeness of dry climates Representativeness of temperate climates Representativeness of continental climates Representativeness of polar and alpine climates				1	1	1	1	1	1	1	2	1	1	2	1	1	1	1	1	1	1		1	1
Representativeness of temperate climates Representativeness of continental climates Representativeness of polar and alpine climates										\vdash	-				-	OF C		-	-	0501	0500	25%	 	Ш
Representativeness of continental climates Representativeness of polar and alpine climates 8% 8% 8% 9% 9% 9% 9% 9% 9% 9% 9% 9% 9% 9% 9% 9%				110/	110/	110/	110/	110/	110/	110/	220/	110/	110/	110/	110/	25%	<u> </u>	-	110/	25%	25%		110/	H
Representativeness of polar and alpine climates				11%	11%	11%	11%	11%	11%	11%	22%	11%	11%		11%	<u> </u>	8%	8%	11%	<u> </u>			11%	8%
										H				370			570	370						370
GLODAL KLEKLISLINIMIVENESS 376 376 376 376 376 376 376 376 376 376 376 376 376 376 376 376 377 377 378 3			GLOBAL REPRESENTATIVENESS	3%	3%	3%	3%	3%	3%	3%	6%	3%	3%	6%	3%	3%	3%	3%	3%	3%	3%	3%	3%	3%

			rative ne c.s.										arati g the								
WORD REFERENCE FEATURES	C.S.1 - ALTA VALLE SECCHIA	C.S.2 - BASSA COLLINA REGGIANA	C.S.3 - GESSI DI ZOLA PREDOSA	C.S.4 - GESSI BOLOGNESI	C.S.5a,b,c - VENA DEL GESSO ROMAGNOLA	C.S.6 - EVAPORITI DI SAN LEO	C.S.7 - GESSI DI ONFERNO	EVAPORITIC KARST AND CAVES OF NORTHERN APENNINES	SANTA NINFA - SICILY - ITALY	VERZINO - CALABRIA - ITALY	PODOLIA - UKRAINE	HARZ - CENTRAL GERMANY	SORBAS - SPAIN	O PINEGA - RUSSIA	O KUNGUR - RUSSIA	O DARHEDI (BIR AL GANHAM) - ALGERIA	NEW MEXICO - USA	NEUQUÉN - ARGENTINA	PUNTA ALEGRE - CUBA	KAVAJA - ALBANIA	SIVAS BASIN
FEATURES DESCRIBED FOR THE FIRST TIME ONE-OF-ITS-KIND FEATURES	3 5	0	2	16 4	5	0	0	23 17	1	2	1	2	2	1	5	0	2	2	0	0	0
FEATURES DESCRIBED FOR THE FIRST TIME		0	2	16	2	0	0	23	1	1	1	0	2	0	0	0	2	0	1	0	0
ONE-OF-ITS-KIND FEATURES		0	1	4	5	1	1	17	1	2	1	2	1	1	5	0	1	2	0	0	0
								VINES													
AGE OF THE EVAPORITE DEPOSITS	LTA VALLE SECCHIA	ASSA COLLINA REGGIANA	ESSI DI ZOLA PREDOSA	ESSI BOLOGNESI	.c - VENA DEL GESSO ROMAGNOLA	VAPORITI DI SAN LEO	ESSI DI ONFERNO	ITIC KARST AND CAVES OF NORTHERN APENNINES	NINFA - SICILY - ITALY	O - CALABRIA - ITALY	A - UKRAINE	CENTRAL GERMANY	S - SPAIN	- RUSSIA	R- RUSSIA	II (BIR AL GANHAM) - ALGERIA	XICO - USA	EN - ARGENTINA	ALEGRE - CUBA	- ALBANIA	TURKEY
HOLOCENE	C.S.1 - ALTA VALLE SECCHIA	C.S.2 - BASSA COLLINA REGGIANA	C.S.3 - GESSI DI ZOLA PREDOSA	C.S.4 - GESSI BOLOGNESI	C.S.5a,b,c - VENA DEL GESSO ROMAGNOLA	C.S.6 - EVAPORITI DI SAN LEO	C.S.7 - GESSI DI ONFERNO	EVAPORITIC KARST AND CAVES OF NORTHERN APENNINES	SANTA NINFA - SICILY - ITALY	VERZINO - CALABRIA - ITALY	PODOLIA - UKRAINE	HARZ - CENTRAL GERMANY	SORBAS - SPAIN	PINEGA - RUSSIA	KUNGUR - RUSSIA	DARHEDI (BIR AL GANHAM) - ALGERIA	NEW MEXICO - USA	NEUQUÉN - ARGENTINA	PUNTA ALEGRE - CUBA	KAVAJA - ALBANIA	SIVAS - TURKEY
HOLOCENE PLEISTOCENE		_	C.S.3 - GESSI DI ZOLA PREDOSA	C.S.4 - GESSI BOLOGNESI	C.S.5a,b,c - VENA DEL GESSO ROMAGNOLA	C.S.6 - EVAPORITI DI SAN LEO	C.S.7 - GESSI DI ONFERNO	EVAPORITIC KARST AND CAVES OF NORTHERN APENNINES	1		PODOLIA - UKRAINE	HARZ - CENTRAL GERMANY	SORBAS - SPAIN	PINEGA - RUSSIA	KUNGUR - RUSSIA			NEUQUÉN - ARGENTINA	PUNTA ALEGRE - CUBA	KAVAJA - ALBANIA	SIVAS - TURKEY
HOLOCENE PLEISTOCENE PLIOCENE		_	C.S.3 - GESSI DI ZOLA PREDOSA	C.S.4 - GESSI BOLOGNESI	C.S.5a,b,c - VENA DEL GESSO ROMAGNOLA	C.S.6 - EVAPORITI DI SAN LEO	C.S.7 - GESSI DI ONFERNO	EVAPORITIC KARST AND CAVES OF NORTHERN APENNINES	1		PODOLIA - UKRAINE	HARZ - CENTRAL GERMANY	SORBAS - SPAIN	PINEGA - RUSSIA	KUNGUR - RUSSIA			NEUQUÉN - ARGENTINA	PUNTA ALEGRE - CUBA	KAVAJA - ALBANIA	SIVAS - TURKEY
HOLOCENE PLEISTOCENE PLIOCENE MIOCENE		_	C.S.3 - GESSI DI ZOLA PREDOSA	C.S.4 - GESSI BOLOGNESI	C.S.5a,b,c - VENA DEL GESSO ROMAGNOLA	C.S.6 - EVAPORITI DI SAN LEO	C.S.7 - GESSI DI ONFERNO	EVAPORITIC KARST AND CAVES OF NORTHERN APENNINES	1		PODOLIA - UKRAINE	HARZ - CENTRAL GERMANY	2 SORBAS - SPAIN	PINEGA - RUSSIA	KUNGUR - RUSSIA			NEUQUÉN - ARGENTINA	PUNTA ALEGRE - CUBA	L KAVAJA - ALBANIA	1
HOLOCENE PLEISTOCENE PLIOCENE MIOCENE OLIGOCENE		C.S.2 - BASSA	C.S.3 - GESSI DI ZOLA PREDOSA	C.S.4 - GESSIB	C.S.5a,b,c - VENA DEL GESSO ROMAGNOLA	C.S.6 - EVAPORITI DI SAN LEO		EVAPORITIC KA	SANTA NINFA -	VERZINO - CAL		HARZ - CENTRAL GERMANY	SORBAS - SPA	PINEGA - RUSSIA	KUNGUR - RUSSIA	DARHEDI (BIR A		NEUQUÉN - ARGENTINA	PUNTA ALEGRE - CUBA		1 1
HOLOCENE PLEISTOCENE PLIOCENE MIOCENE OLIGOCENE EOCENE		C.S.2 - BASSA	C.S.3 - GESSI DI ZOLA PREDOSA	C.S.4 - GESSIB	C.S.5a,b,c - VENA DEL GESSO ROMAGNOLA	C.S.6 - EVAPORITI DI SAN LEO		EVAPORITIC KA	SANTA NINFA -	VERZINO - CAL		HARZ - CENTRAL GERMANY	SORBAS - SPA	PINEGA - RUSSIA	KUNGUR - RUSSIA	DARHEDI (BIR A		NEUQUÉN - ARGENTINA	PUNTA ALEGRE - CUBA		1
HOLOCENE PLEISTOCENE PLIOCENE MIOCENE OLIGOCENE EOCENE PALEOCENE		C.S.2 - BASSA	C.S.3 - GESSI DI ZOLA PREDOSA	C.S.4 - GESSIB	C.S.5a,b,c - VENA DEL GESSO ROMAGNOLA	C.S.6 - EVAPORITI DI SAN LEO		EVAPORITIC KA	SANTA NINFA -	VERZINO - CAL		HARZ - CENTRAL GERMANY	SORBAS - SPA	PINEGA - RUSSIA	KUNGUR - RUSSIA	DARHEDI (BIR A		NEUQUÉN - ARGENTINA	PUNTA ALEGRE - CUBA		1
HOLOCENE PLEISTOCENE PLIOCENE MIOCENE OLIGOCENE EOCENE		C.S.2 - BASSA	C.S.3 - GESSI DI ZOLA PREDOSA	C.S.4 - GESSIB	C.S.5a,b,c - VENA DEL GESSO ROMAGNOLA	C.S.6 - EVAPORITI DI SAN LEO		EVAPORITIC KA	SANTA NINFA -	VERZINO - CAL		HARZ - CENTRAL GERMANY	SORBAS - SPA	PINEGA - RUSSIA	KUNGUR - RUSSIA	DARHEDI (BIR A		DEUQUÉN - ARGENTINA	PUNTA ALEGRE - CUBA		1 1

1 6%

6%

1 1 6% 6%

2 11%

TRIASSIC

DEVONIAN SILURIAN ORDOVICIAN CAMBRIAN **PROTEROZOIC** ARCHEAN

PERMIAN CARBONIFEROUS

NUMBER OF GEOLOGIC PERIODS

REPRESENTATIVENESS 6%

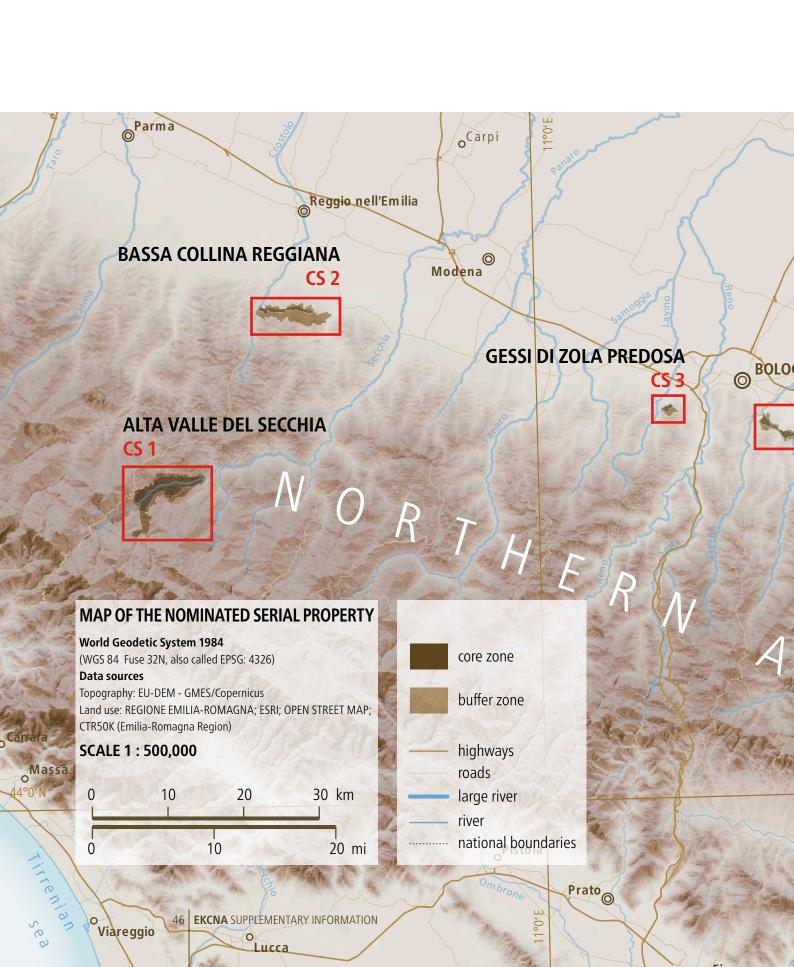
1

1

1 2 6% 11%

1

1

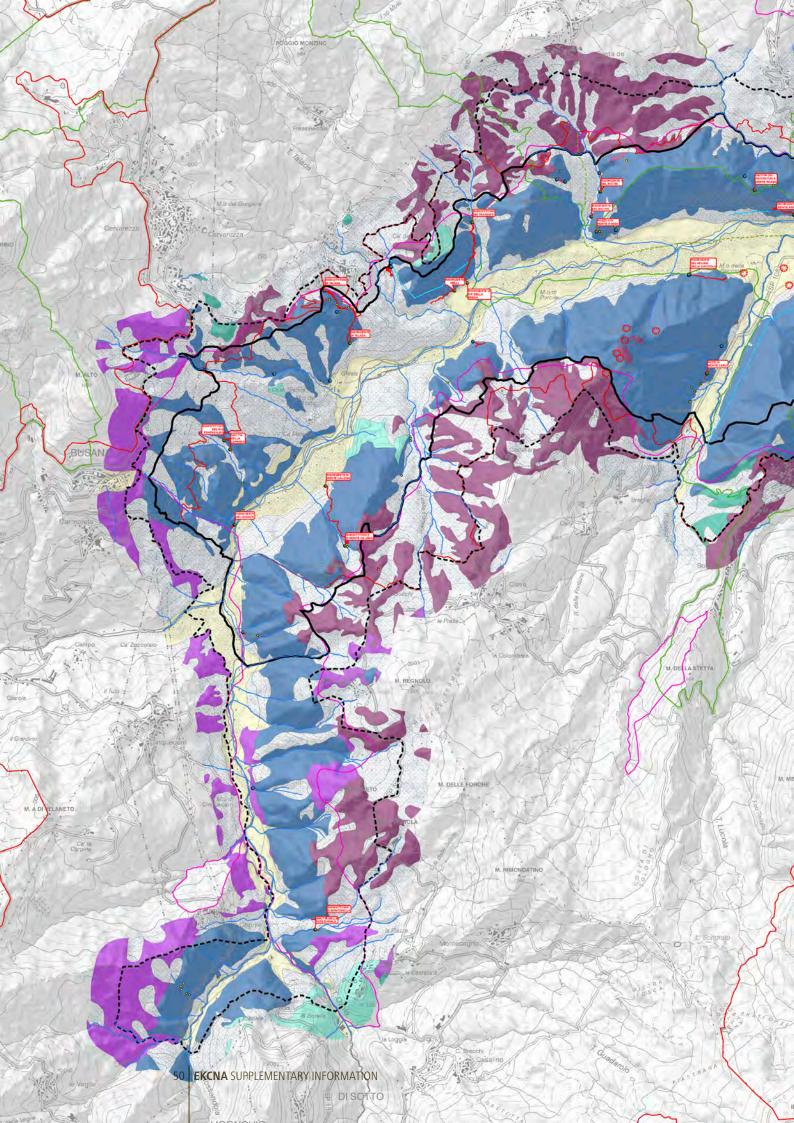


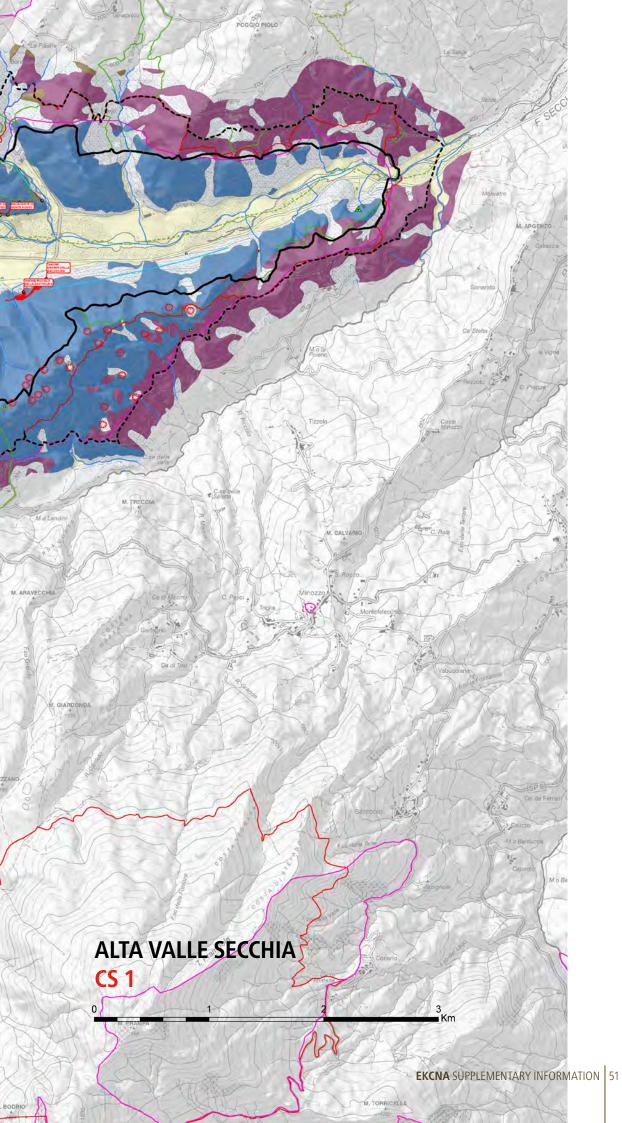


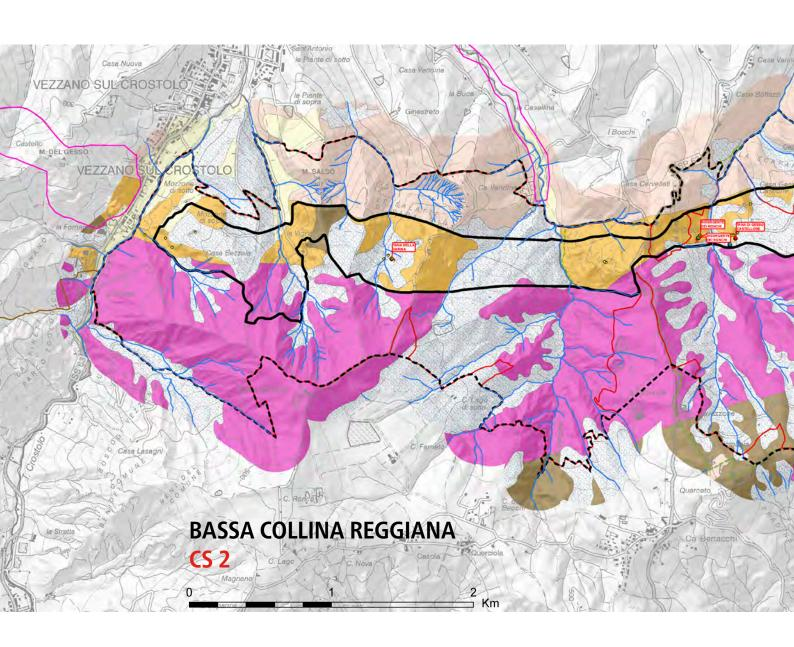
Maps of the key geo-attributes and the protective designations

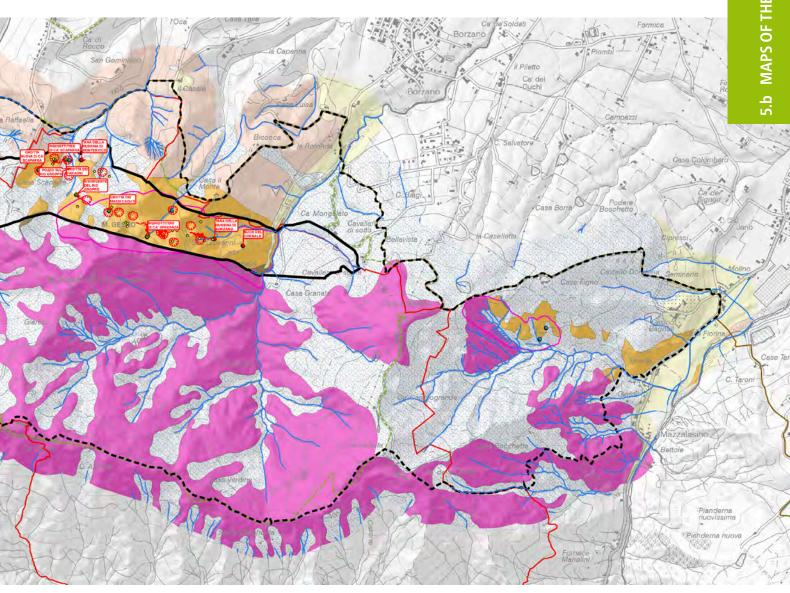
Printed maps previews for reference only. Please view them at full scale from the PDF file available in the DVD or online at link: https://regioneer.it/EKCNA-additional-information

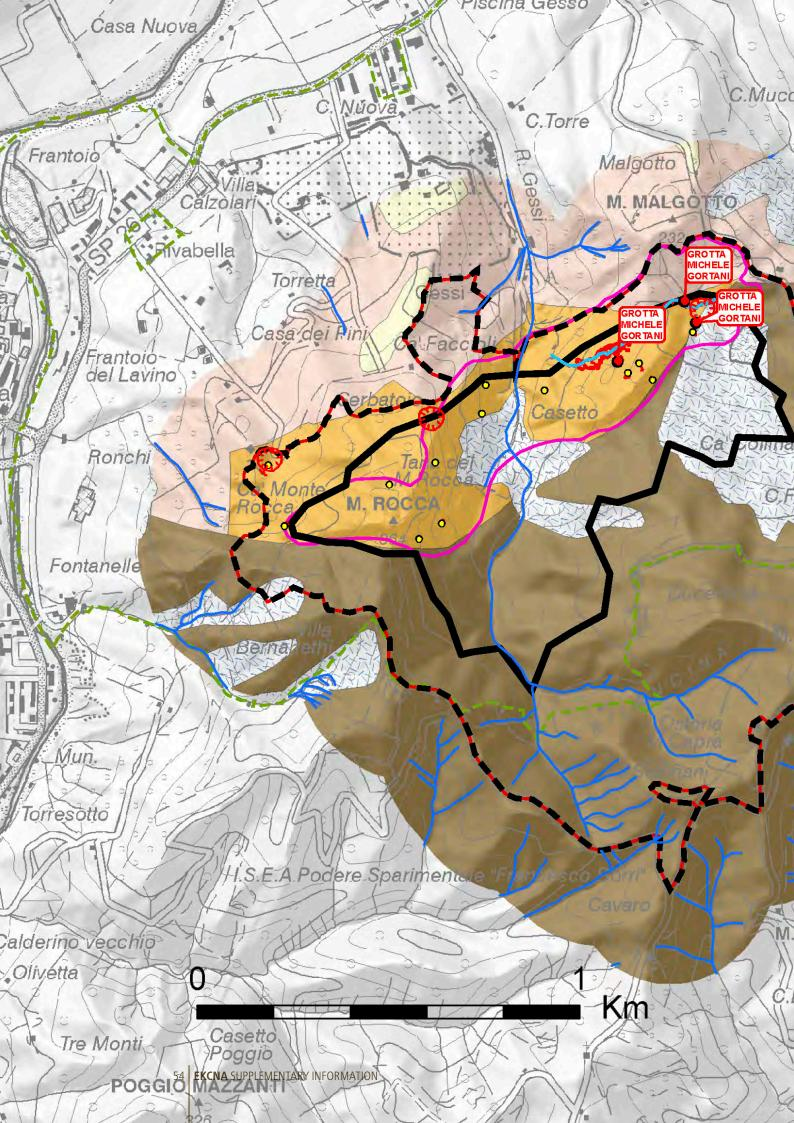
Con	Property boundaries	To query the maps, it is necessary to download and open
	nponent Sites boundaries	the PDF files with Acrobat Reader DC since it is the only
■ Buff	fer zones	software capable to show the layers individually, and to switch them off when necessary.
otective o	designations	If the PDF is opened in a web browser or using a preview
Nat	ura 2000 protected areas	application, the layers may be hidden or merged together
Nat	ional Park	
Reg	jional Park	
Reg	gional Reserve	
Geo	osites	
Prof	tected Landscape	
Leg	islative decree n.42/2004, Art. 136	
es		
	es of maximum importance es of maximum speleological importance	
cave	es of medium speleological importance es of modest importance, occluded or destroyed	
cave	es extensions	
ological	and speleological features	
	springs	
surf	face hydrography	
— hyp	ogean water flow	
🕽 doli	ines	
logical	units	
_	tinental deposits from the Quaternary	
Con		
_	pe deposits	
Slop Exte		and huge ophiolitic olistostromes.
Slop Exte Class. Age:	pe deposits ernal Ligurian Domain - Internal succession ical Helmintoides calcareous flysch deposits, containing ophiolitic breccias	
Slop Exte Class Age: Exte Ophic	pe deposits ernal Ligurian Domain - Internal succession ical Helmintoides calcareous flysch deposits, containing ophiolitic breccias Cretaceous to Middle Eocene ernal Ligurian Domain - External succession	and marly limestones. Age: Cretaceous to Middle Eocene
Slop Exte Class. Age: Exte Ophia Subl Trans Tusc The co	pe deposits ernal Ligurian Domain - Internal succession ical Helmintoides calcareous flysch deposits, containing ophiolitic breccias Cretaceous to Middle Eocene ernal Ligurian Domain - External succession olitic breccias, pelagic limestones and shales, turbidite calcarenites, marlstones ligurian Domain	and marly limestones. Age: Cretaceous to Middle Eocene urian Basin
Exteclasss Age: Exteclasss Age: Sublitation Trans Tusc The co Age: Uml The co	pe deposits ernal Ligurian Domain - Internal succession ical Helmintoides calcareous flysch deposits, containing ophiolitic breccias Cretaceous to Middle Eocene ernal Ligurian Domain - External succession olitic breccias, pelagic limestones and shales, turbidite calcarenites, marlstones ligurian Domain sitional domain, between the continental Apulia microplate and the oceanic Ligurian Domain - Cervarola Unit continental margin of the Apulia microplate: Shales, limestones and volcanic-bea	and marly limestones. Age: Cretaceous to Middle Eocene urian Basin uring turbidite sandstones and conglomerates. urmed and non-metamorphic; They consist mainly of
Slop Extectors Age: Extectory Ophic Sublitation Trans Tusc The coalcal Uml The coalcal Uml The horizontal The coalcal	cernal Ligurian Domain - Internal succession cical Helmintoides calcareous flysch deposits, containing ophiolitic breccias Cretaceous to Middle Eocene cernal Ligurian Domain - External succession colitic breccias, pelagic limestones and shales, turbidite calcarenites, marlstones digurian Domain citional domain, between the continental Apulia microplate and the oceanic Ligurian Domain - Cervarola Unit continental margin of the Apulia microplate: Shales, limestones and volcanic-bear Paleocene to Oligocene bro-Marchean-Romagnan Domain cutermost of the orogenic wedge. They lie below the Tuscan units, are less defor	and marly limestones. Age: Cretaceous to Middle Eocene urian Basin uring turbidite sandstones and conglomerates.
Externology Sublations Tuscon Age: Umlations Umlations Umlations Age: Ape	ernal Ligurian Domain - Internal succession cical Helmintoides calcareous flysch deposits, containing ophiolitic breccias Cretaceous to Middle Eocene ernal Ligurian Domain - External succession colitic breccias, pelagic limestones and shales, turbidite calcarenites, marlstones ligurian Domain sitional domain, between the continental Apulia microplate and the oceanic Ligu can Domain - Cervarola Unit continental margin of the Apulia microplate: Shales, limestones and volcanic-bee Paleocene to Oligocene bro-Marchean-Romagnan Domain putermost of the orogenic wedge. They lie below the Tuscan units, are less defor reous-marly sediments, hemipelagic marls, silicidastic turbidites. Age: Late Trias bro-Marchean-Romagnan Domain putermost of the orogenic wedge. They lie below the Tuscan units, are less defor	and marly limestones. Age: Cretaceous to Middle Eocene urian Basin uring turbidite sandstones and conglomerates. uring and non-metamorphic; They consist mainly of sic-early Messinian uring and non-metamorphic; They consist mainly of sic-early Messinian
Externological Sublations of the Calcass Age: Sublations Trans Tuscon Age: Umlations Umlations Age: Ape Sedin	ernal Ligurian Domain - Internal succession cical Helmintoides calcareous flysch deposits, containing ophiolitic breccias Cretaceous to Middle Eocene ernal Ligurian Domain - External succession olitic breccias, pelagic limestones and shales, turbidite calcarenites, marlstones digurian Domain sitional domain, between the continental Apulia microplate and the oceanic Ligurian Domain - Cervarola Unit continental margin of the Apulia microplate: Shales, limestones and volcanic-bea Paleocene to Oligocene bro-Marchean-Romagnan Domain outermost of the orogenic wedge. They lie below the Tuscan units, are less defor reous-marly sediments, hemipelagic marls, siliciclastic turbidites. Age: Late Trias bro-Marchean-Romagnan Domain outermost of the orogenic wedge. They lie below the Tuscan units, are less defor reous-marly sediments, hemipelagic marls, siliciclastic turbidites. Age: Late Trias tenninic Epiligurian Succession (pre-evaporitic)	and marly limestones. Age: Cretaceous to Middle Eocene urian Basin uring turbidite sandstones and conglomerates. uring and non-metamorphic; They consist mainly of sic-early Messinian uring and non-metamorphic; They consist mainly of sic-early Messinian
Exteclasss Age: Exteclasss Age: Sublation Trans Tusco Age: Umlatic calcai Umlatic of calcai Ape Sediri Gyp	ernal Ligurian Domain - Internal succession cical Helmintoides calcareous flysch deposits, containing ophiolitic breccias Cretaceous to Middle Eocene ernal Ligurian Domain - External succession colitic breccias, pelagic limestones and shales, turbidite calcarenites, marlstones ligurian Domain sitional domain, between the continental Apulia microplate and the oceanic Ligu can Domain - Cervarola Unit continental margin of the Apulia microplate: Shales, limestones and volcanic-bea Paleocene to Oligocene bro-Marchean-Romagnan Domain putermost of the orogenic wedge. They lie below the Tuscan units, are less defor reous- marly sediments, hemipelagic marls, siliciclastic turbidites. Age: Late Trias bro-Marchean-Romagnan Domain putermost of the orogenic wedge. They lie below the Tuscan units, are less defor reous- marly sediments, hemipelagic marls, siliciclastic turbidites. Age: Late Trias terninic Epiligurian Succession (pre-evaporitic) mentary succession that non-conformably covers only the Ligurian Units	and marly limestones. Age: Cretaceous to Middle Eocene urian Basin uring turbidite sandstones and conglomerates. urmed and non-metamorphic; They consist mainly of sic-early Messinian urmed and non-metamorphic; They consist mainly of sic-early Messinian
Slop Extected Class Age: Extectophic Sublitation Tuscome Calcal Umb The calcal Ape Sedir Gyp Post	ernal Ligurian Domain - Internal succession cical Helmintoides calcareous flysch deposits, containing ophiolitic breccias Cretaceous to Middle Eocene ernal Ligurian Domain - External succession colitic breccias, pelagic limestones and shales, turbidite calcarenites, marlstones digurian Domain sitional domain, between the continental Apulia microplate and the oceanic Ligu can Domain - Cervarola Unit continental margin of the Apulia microplate: Shales, limestones and volcanic-bee Paleocene to Oligocene bro-Marchean-Romagnan Domain cutermost of the orogenic wedge. They lie below the Tuscan units, are less defor reous-marly sediments, hemipelagic marls, siliciclastic turbidites. Age: Late Trias coro-Marchean-Romagnan Domain cutermost of the orogenic wedge. They lie below the Tuscan units, are less defor reous-marly sediments, hemipelagic marls, siliciclastic turbidites. Age: Late Trias constructed by sediments, hemipelagic marls, siliciclastic turbidites. Age: Late Trias constructed by sediments, hemipelagic marls, siliciclastic turbidites. Age: Late Trias constructed by sediments, hemipelagic marls, siliciclastic turbidites. Age: Late Trias constructed by sediments, hemipelagic marls, siliciclastic turbidites. Age: Late Trias constructed by sediments, hemipelagic marls, siliciclastic turbidites. Age: Late Trias constructed by sediments, hemipelagic marls, siliciclastic turbidites. Age: Late Trias constructed by sediments, hemipelagic marls, siliciclastic turbidites. Age: Late Trias constructed by sediments, hemipelagic marls, siliciclastic turbidites. Age: Late Trias constructed by sediments, hemipelagic marls, siliciclastic turbidites. Age: Late Trias constructed by sediments and the constructed by sediments and the constructed by sediments and the constructed by sediments and the constructed by sediments and the constructed by sediments and the constructed by sediments and the constructed by sediments and the constructed by sediments and the constructed by sediments and the constructed by sediments and the const	and marly limestones. Age: Cretaceous to Middle Eocene urian Basin uring turbidite sandstones and conglomerates. uring turbidite sandstones and conglomerates. uring and non-metamorphic; They consist mainly of sic-early Messinian uring turbidite sandstones and conglomerates.
Slop Exter Class. Age: Exter Ophin Sublation Trans Tusc The calcar Age: Umbar The acalcar Ape Sedir Gyp Post	ernal Ligurian Domain - Internal succession cical Helmintoides calcareous flysch deposits, containing ophiolitic breccias Cretaceous to Middle Eocene ernal Ligurian Domain - External succession olitic breccias, pelagic limestones and shales, turbidite calcarenites, marlstones digurian Domain sitional domain, between the continental Apulia microplate and the oceanic Ligurian Domain - Cervarola Unit continental margin of the Apulia microplate: Shales, limestones and volcanic-bea Paleocene to Oligocene bro-Marchean-Romagnan Domain outermost of the orogenic wedge. They lie below the Tuscan units, are less defor reous-marly sediments, hemipelagic marls, siliciclastic turbidites. Age: Late Trias bro-Marchean-Romagnan Domain outermost of the orogenic wedge. They lie below the Tuscan units, are less defor reous-marly sediments, hemipelagic marls, siliciclastic turbidites. Age: Late Trias enninic Epiligurian Succession (pre-evaporitic) mentary succession that non-conformably covers only the Ligurian Units sum and clay. Messinian Mediterranean evaporitic phase	and marly limestones. Age: Cretaceous to Middle Eocene urian Basin uring turbidite sandstones and conglomerates. uring turbidite sandstones and conglomerates. uring and non-metamorphic; They consist mainly of sic-early Messinian uring turbidite sandstones and conglomerates.

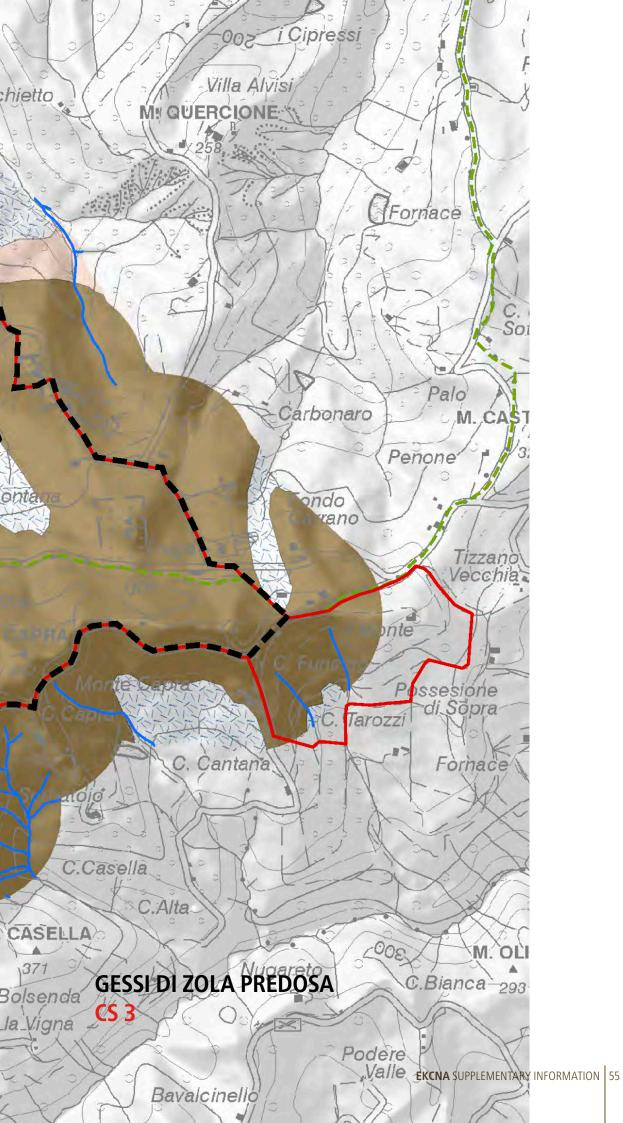


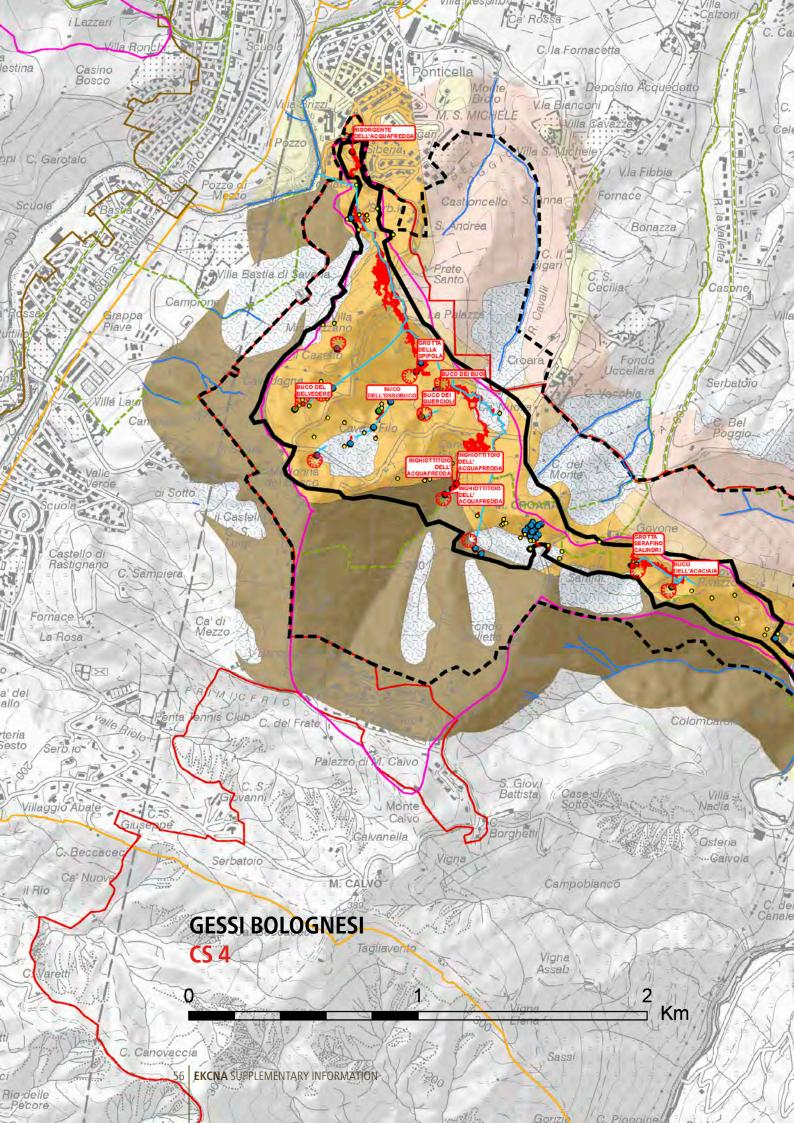


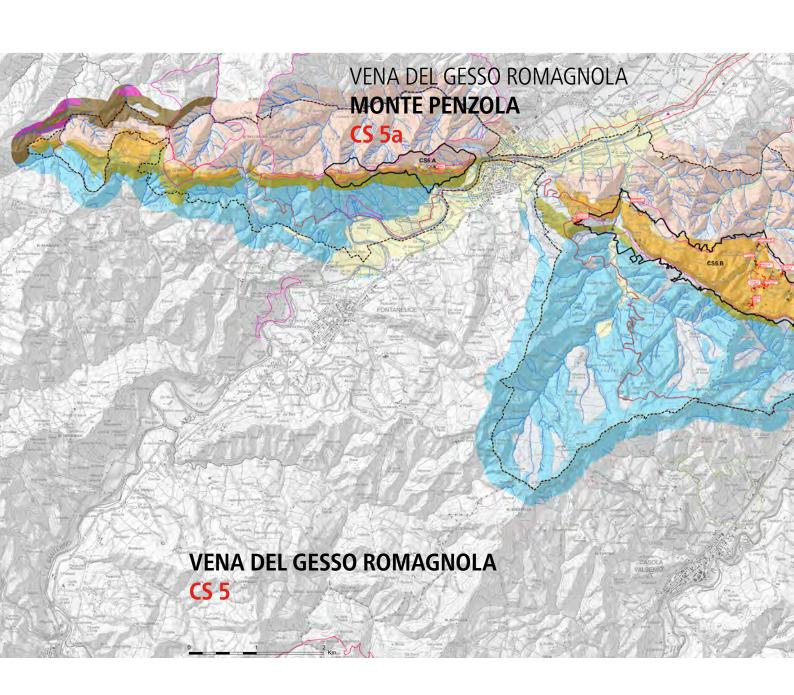


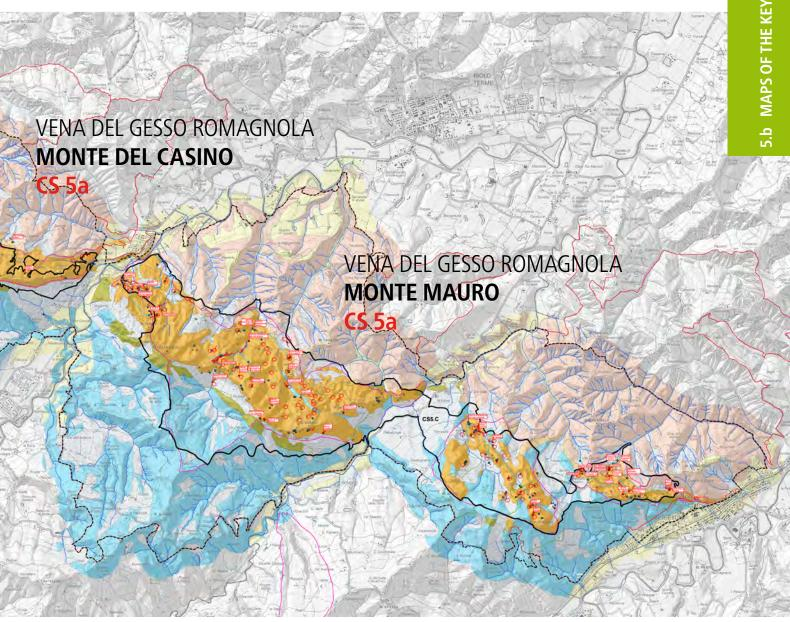


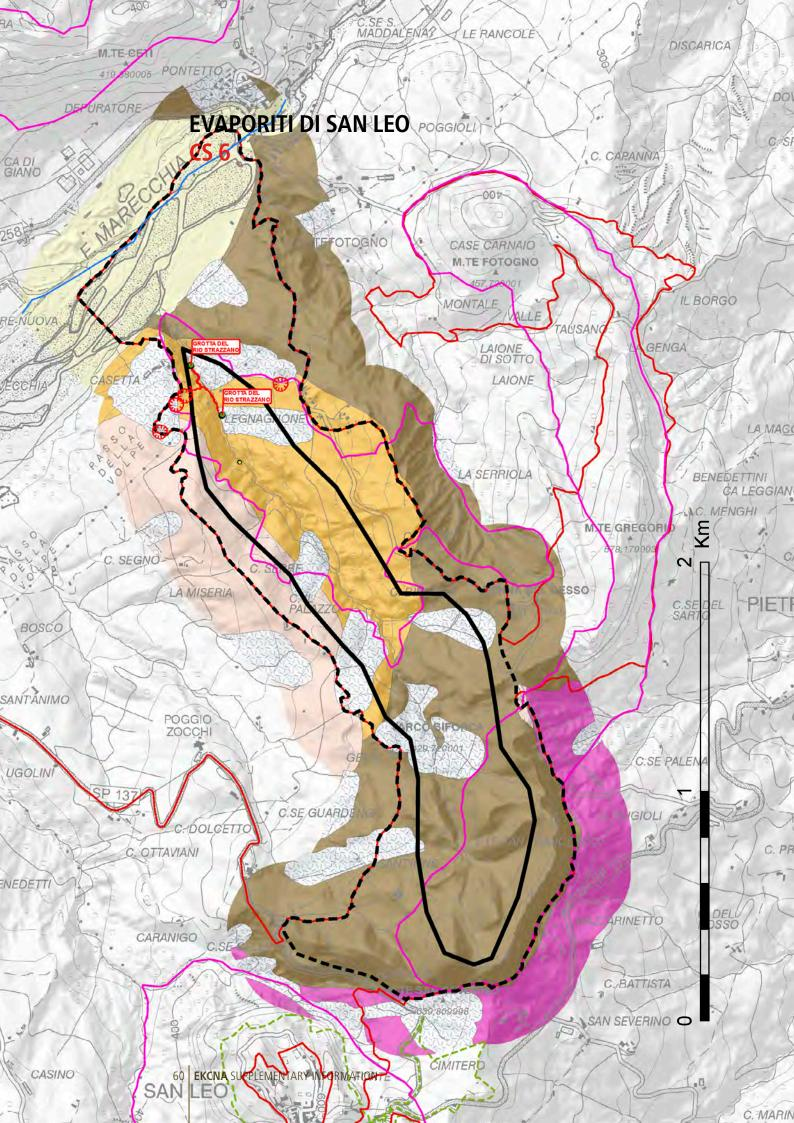


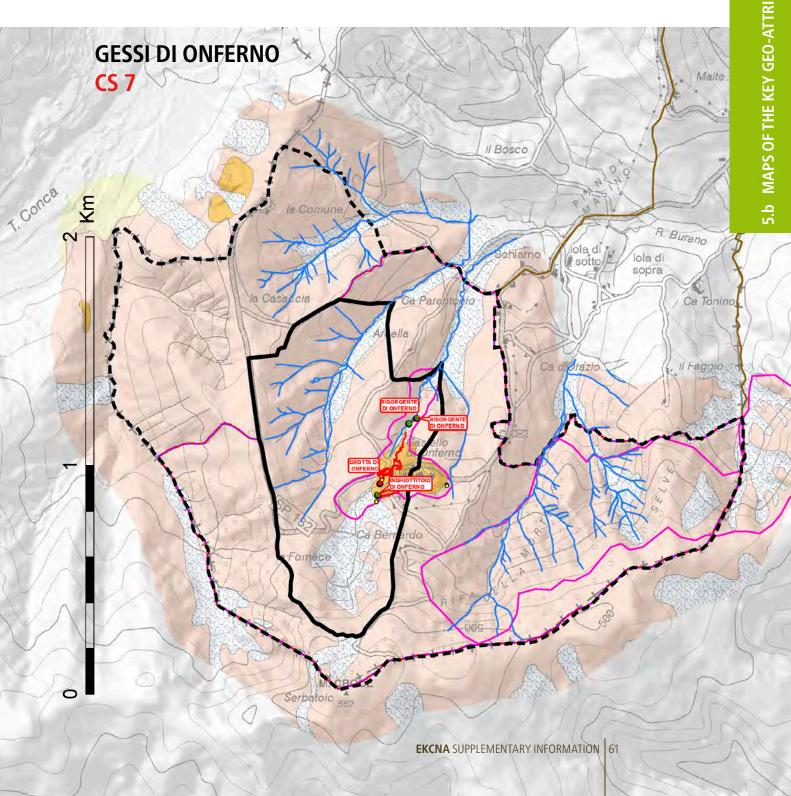


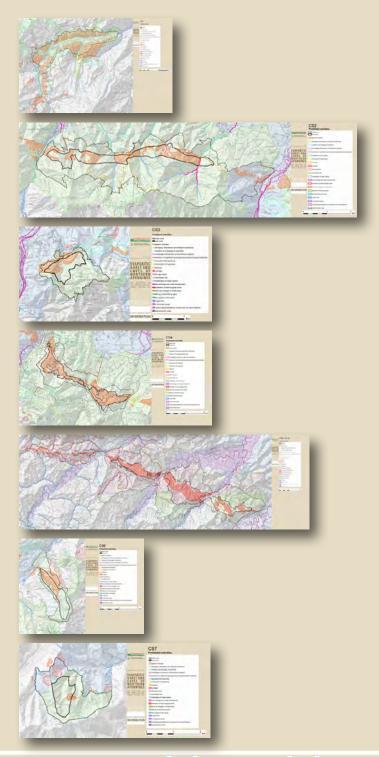












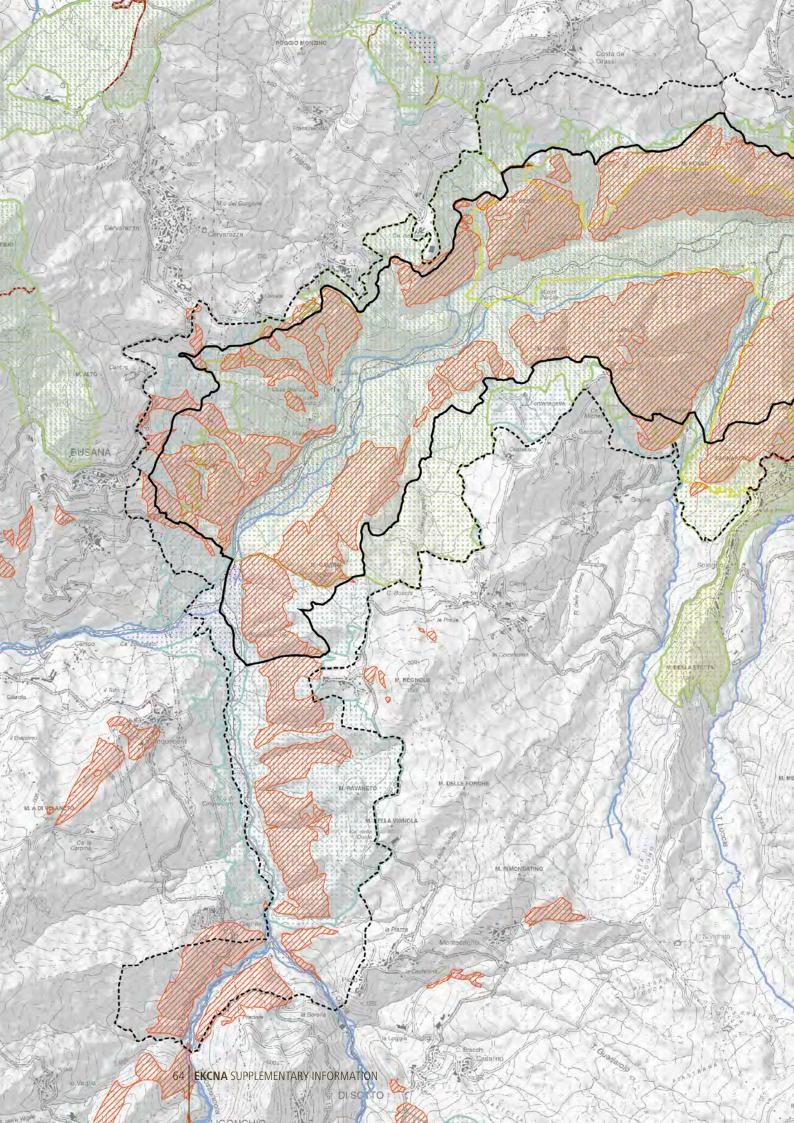
Maps of the prohibited activities

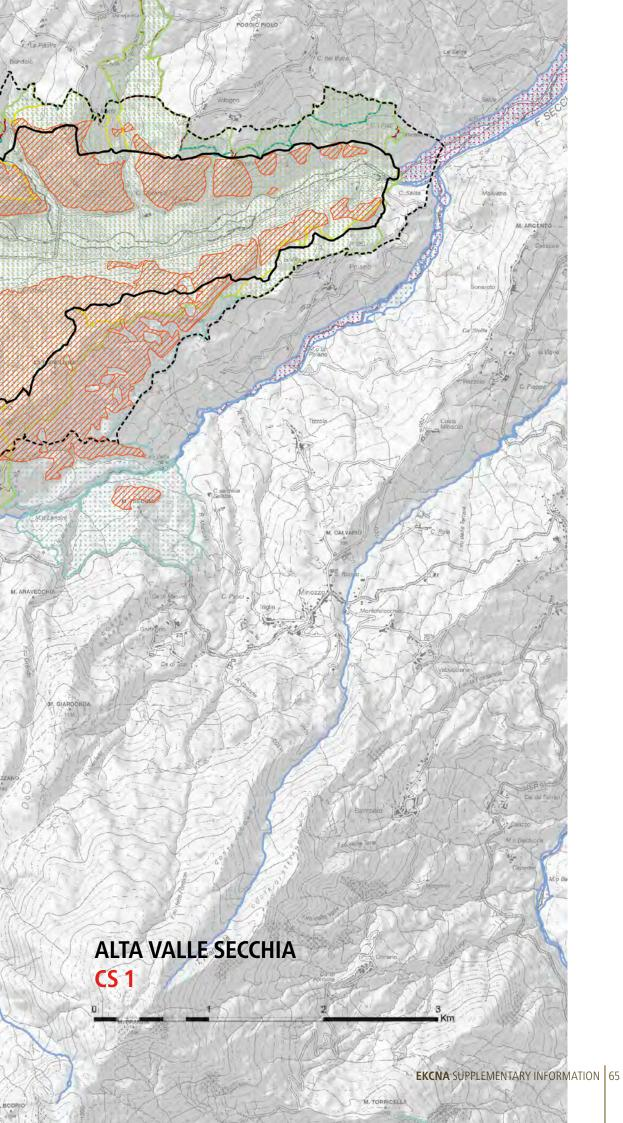
Printed maps previews for reference only. Please view them at full scale from the PDF file available in the DVD or online at link: https://regioneer.it/EKCNA-additional-information

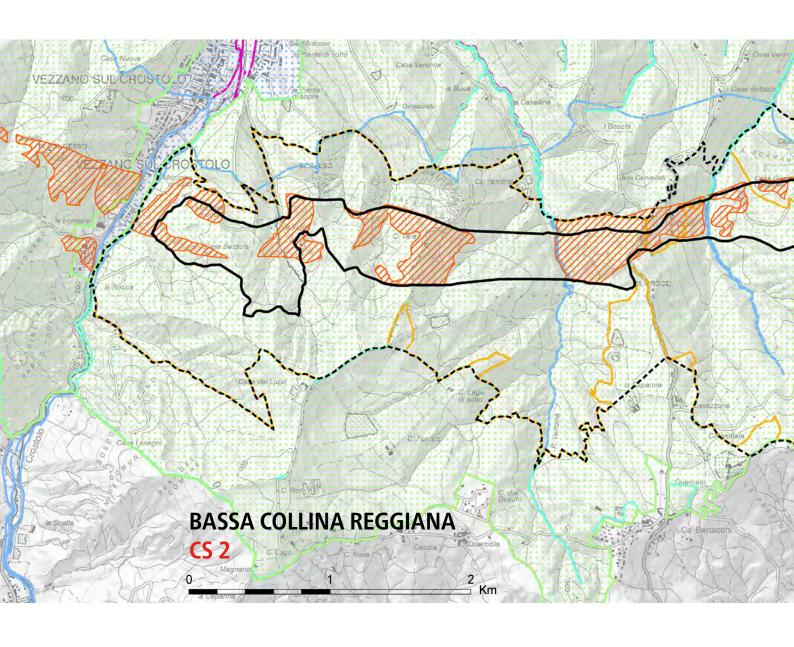
Nominated Property boundaries Component Sites boundaries ■ Buffer zones **Prohibited activities** gypsum outcrops damaging, disturbance and killing of local fauna collection and damage of local flora unmanaged introduction of allochtonous species extraction of significant geological and palaeontological materials excavation and quarrying introduction of explosives camping overflight off-road transit motorboats use modification of water regime • • new buildings and roads development realization of technological works land-use changes in forest areas affixing of advertising signs free access to the caves to light fires to illuminate caves morphological alterations of karst and non-karst features total protection area

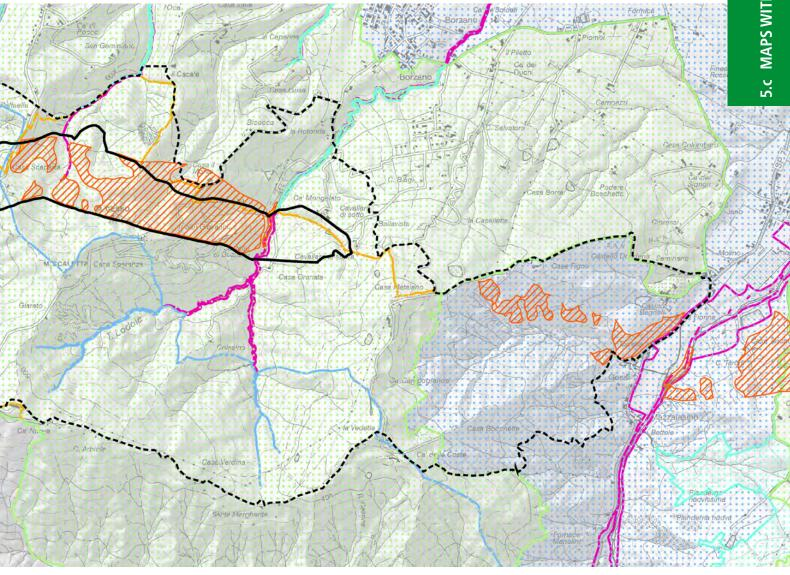
To query the maps, it is necessary to download and open the PDF files with **Acrobat Reader DC** since it is the only software capable to show the layers individually, and to switch them off when necessary.

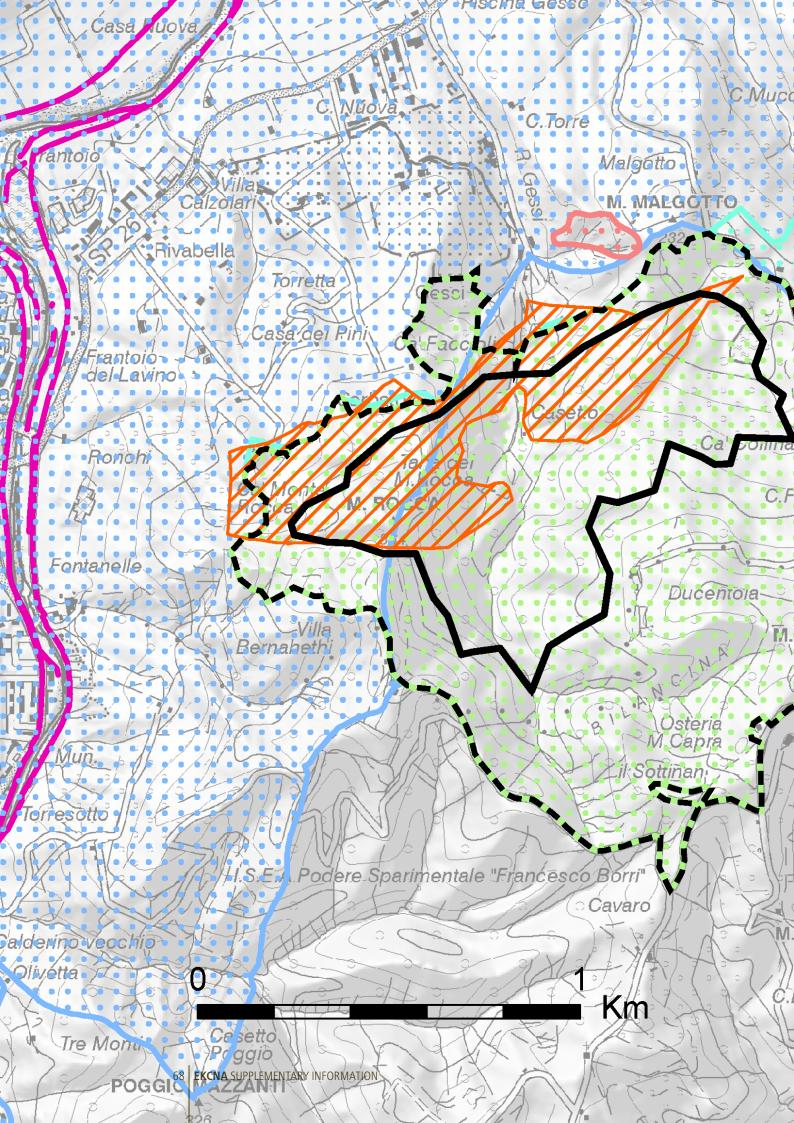
If the PDF is opened in a web browser or using a preview application, the layers may be hidden or merged together.

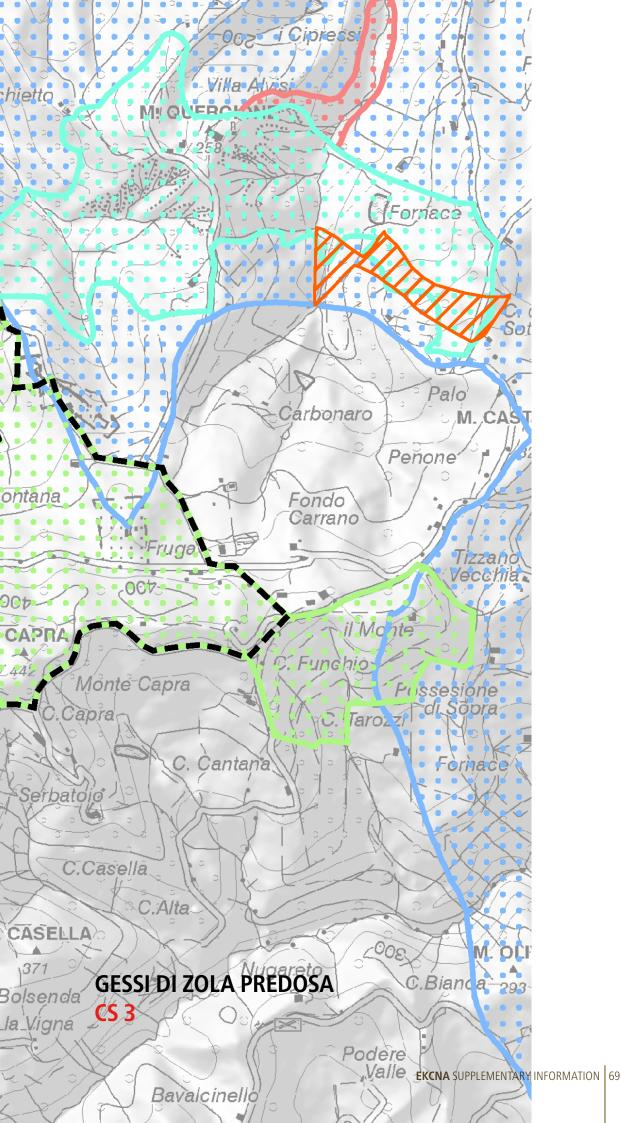


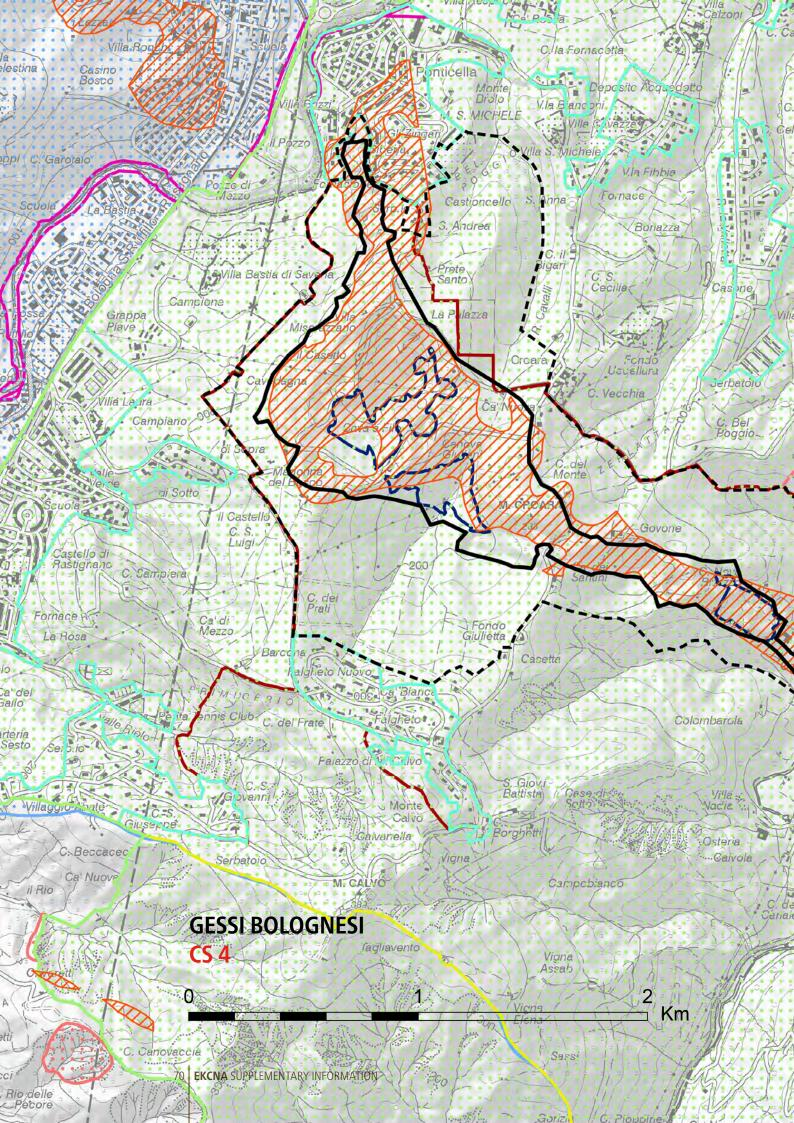


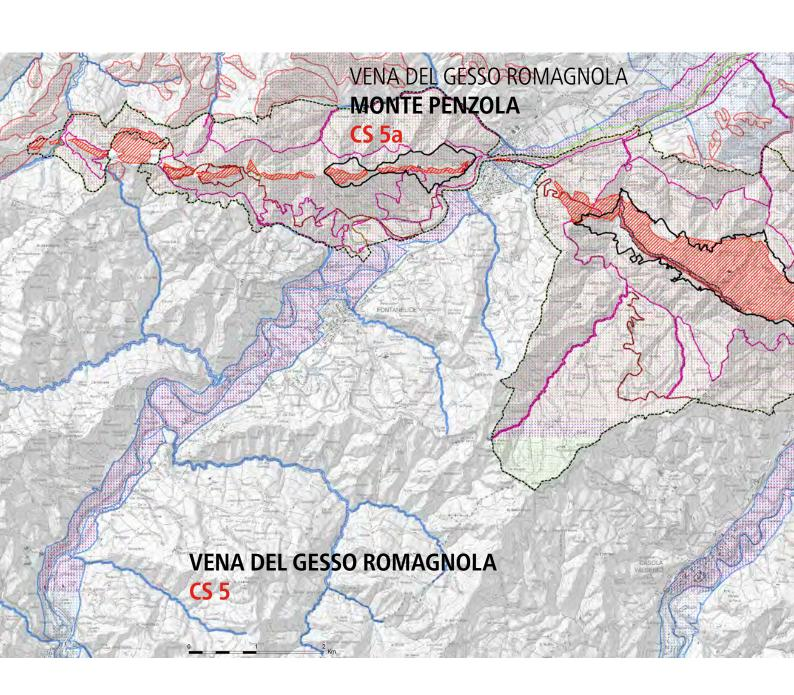


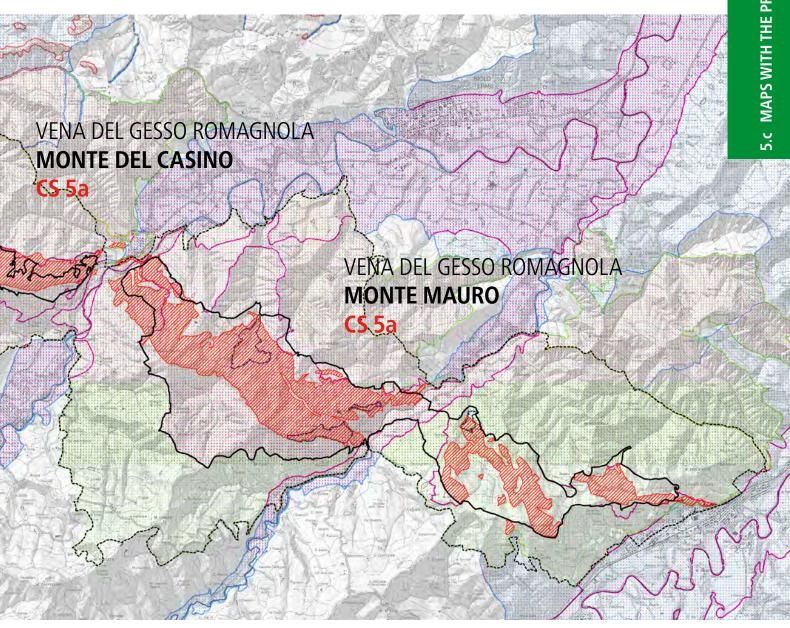


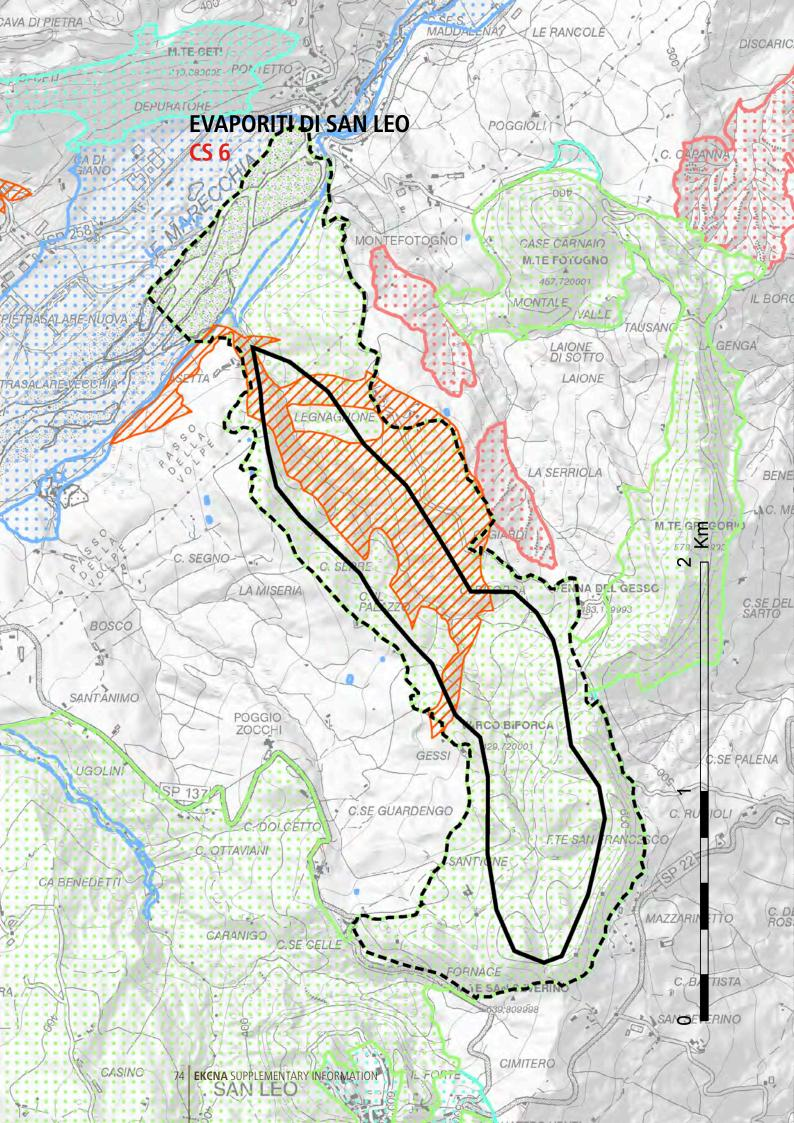


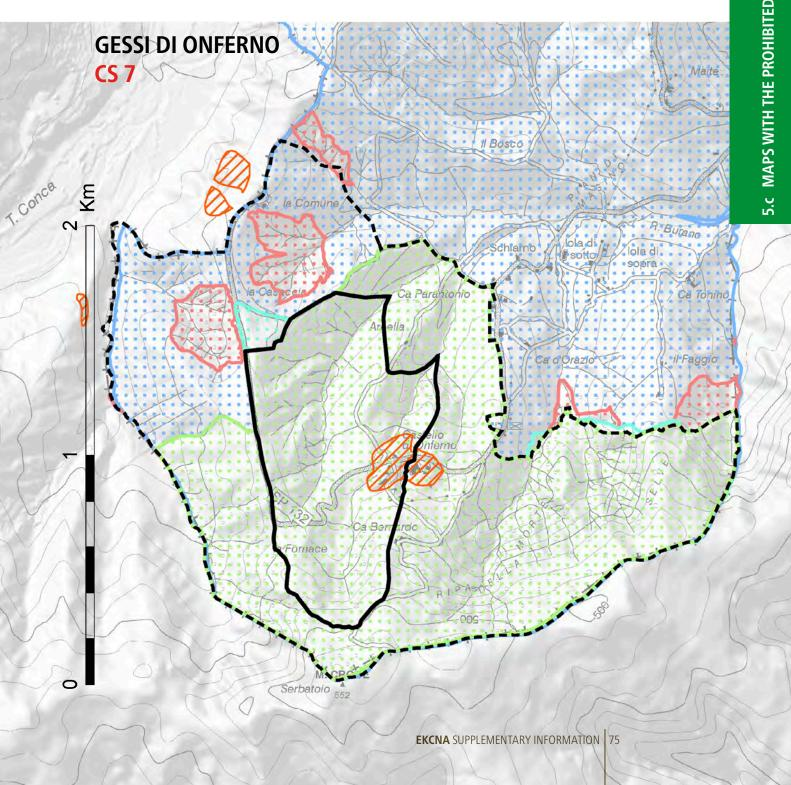












EKCNA_Supplementary Information_2023

► EKCNA-SI Supplementary Information 2023.pdf

EKCNA-SI-Q1_Comparative-Analysis

EKCNA-SI-Q1 quantitative-analysis-data 2023.xlsx

EKCNA-SI-Q5b Attributes-and-protection

■ README.pdf

EKCNA_M_CS1 Geo-attributes and protective designations.pdf

EKCNA_M_CS2 Geo-attributes and protective designations.pdf

EKCNA M CS3 Geo-attributes and protective designations.pdf

EKCNA M CS4 Geo-attributes and protective designations.pdf

EKCNA_M_CS5abc Geo-attributes and protective designations.pdf

EKCNA M CS6 Geo-attributes and protective designations.pdf

EKCNA M CS7 Geo-attributes and protective designations.pdf

EKCNA_M_GIS Data_Geo-attributes and protective designations

EKCNA source shapefiles answer 5b.zip

EKCNA-SI-Q5c_Prohibited-Activities

► README.pdf

EKCNA M CS1 Prohibited activities.pdf

EKCNA_M_CS2 Prohibited activities.pdf

EKCNA_M_CS3 Prohibited activities.pdf

EKCNA M CS4 Prohibited activities.pdf

EKCNA_M_CS5abc Prohibited activities.pdf

EKCNA M CS6 Prohibited activities.pdf

EKCNA M CS7 Prohibited activities.pdf

EKCNA M GIS Data Prohibited activities

EKCNA source shapefiles answer 5c.zip

EKCNA-SI-Q6e Staffing and Funding

► EKCNA Staffing data.xlsx EKCNA Funding data.xlsx

EKCNA Nomination Documents 2022

→ EKCNA-ND-A_Executive-Summary-EN_2022.pdf

EKCNA-ND-B_Nomination-Dossier_2022.pdf

EKCNA-ND-C_Annexes_2022.pdf

EKCNA-ND-D_Maps-and-Plan_2022.pdf

EKCNA-ND-D Maps-and-Plan-M1 2022.pdf

EKCNA-ND-D_Maps-and-Plan-M2_2022.pdf

EKCNA-ND-D_Maps-and-Plan-M3_2022.pdf

EKCNA-ND-D_Maps-and-Plan-M4_2022.pdf

EKCNA-ND-E_GIS-property-boundaries_2022.zip

EKCNA-ND-F_project-OMS_2022.pdf



